STRATEGIC PLANNING AND INFRASTRUCTURE COMMITTEE MEETING

Date: Monday 21 March 2022

Time: 6.30 pm

Venue: Town Hall, High Street, Maidstone

Membership:

Councillors Clark, Cooper (Chairman), Garten, Mrs Grigg, McKay, Munford, Russell, Spooner and Springett (Vice-Chairman)

The Chairman will assume that all Members will read the reports before attending the meeting. Officers are asked to assume the same when introducing reports.

AGENDA Page No.

- 1. Apologies for Absence
- 2. Notification of Substitute Members
- 3. Urgent Items
- 4. Notification of Visiting Members
- 5. Disclosures by Members and Officers
- 6. Disclosures of Lobbying
- 7. To consider whether any items should be taken in private because of the possible disclosure of exempt information.
- 8. Minutes of the Meeting Held on 8 March 2022

1 - 4

9. Presentation of Petitions

Notice has been given pursuant to Council Procedure Rule 13 of the intention to present a petition in the following terms:

Maidstone Borough Council is proposing to build over 2000 houses on farmland at Lidsing, a small hamlet of 13 houses near Hempstead, Lordswood and Bredhurst. The area is accessed by country roads which will be completely grid-locked by the development. The only road improvement proposed to support the additional traffic – probably an additional 4000 cars or 10,000 extra car journeys every day – is a spur road to the M2 motorway which will destroy an Area of Outstanding Natural Beauty. Local communities will be overwhelmed. Health services locally are already over-stretched and will not cope

Issued on Friday 11 March 2022

Continued Over/:

Alisan Brown



with the needs of potentially 8000 extra residents.

The so-called 'Lidsing Garden Village' is proposed in Maidstone Borough Council's new Local Plan but so far there has been very little community engagement from MBC. Local people – even those who have lived their whole lives in Lidsing knew nothing about the proposals until they found out via social media! The first consultation in December 2020 received 1700 objections against the Lidsing proposal which MBC have seemingly ignored; the results from the second public consultation in December 2021 are still being analysed, however, MBC have stated that the 'majority' of the 2250 objections received relate to the proposed Lidsing Garden Development.

If this development goes ahead on a greenfield site with the spur road in an Area of Outstanding Natural Beauty and next to Bredhurst Woods with SNCI status, it will adversely affect many people's lives and set a dangerous precedent for other large developments in areas which should remain protected.

Please help Save Lidsing and the countryside and protect this area for future generations. Let Maidstone Borough Council know that they cannot ignore local people by signing and sharing this petition.

- 10. Question and Answer Session for Members of the Public
- 11. Questions from Members to the Chairman (if any)
- 12. Committee Work Programme
- 13. Reports of Outside Bodies
- 14. Local Plan Review Requirements Leading to Submission

6 - 75

5

PART II

To move that the public be excluded for the items set out in Part II of the Agenda because of the likely disclosure of exempt information for the reasons specified having applied the Public Interest Test.

Head of Schedule 12 A and Brief Description

 Exempt Appendix 1 (Item 14 - Local Plan Review Requirements Leading to Submission) - Draft Statements of Common Ground Paragraph 3 –
Information relating
to the financial or
business affairs of an
individual (including
the authority holding
that information)

76 - 228

INFORMATION FOR THE PUBLIC

In order to ask a question at this meeting, please call **01622 602899** or email **committee@maidstone.gov.uk** by 5 p.m. one clear working day before the meeting (i.e. by 5 p.m. on Thursday 17 March 2022). You will need to provide the full text in writing.

If your question is accepted, you will be provided with instructions as to how you can access the meeting.

In order to make a statement in relation to an item on the agenda, please call **01622 602899** or email <u>committee@maidstone.gov.uk</u> by 5 p.m. one clear working day before the meeting (i.e. by 5 p.m. on Thursday 17 March 2022). You will need to tell us which agenda item you wish to speak on.

If you require this information in an alternative format please contact us, call **01622 602899** or email **committee@maidstone.gov.uk**.

To find out more about the work of the Committee, please visit www.maidstone.gov.uk.

Should you wish to refer any decisions contained in these minutes **General Educations**Committee, please submit a Decision Referral Form, signed by three Councillors, to the Head of Policy, Communications and Governance by: 18 March 2022

MAIDSTONE BOROUGH COUNCIL

STRATEGIC PLANNING AND INFRASTRUCTURE COMMITTEE

MINUTES OF THE MEETING HELD ON TUESDAY 8 MARCH 2022

Present: Councillors Clark, Cooper (Chairman), Garten,

Mrs Grigg, Munford, Russell, Spooner and Springett

Also Present: Councillor English

183. APOLOGIES FOR ABSENCE

Apologies were received from Councillor McKay.

184. NOTIFICATION OF SUBSTITUTE MEMBERS

There were no Substitute Members.

185. URGENT ITEMS

There were no urgent items.

186. CHANGE TO THE ORDER OF BUSINESS

Item 17 – Local Plan Review Update would be considered after Item 13 – Reports of Outside Bodies, to ensure that the relevant officer was in attendance to introduce the former.

187. NOTIFICATION OF VISITING MEMBERS

Councillor English was present as a Visiting Member for Item 15 – Working with the Maidstone Cycle Campaign Forum.

188. DISCLOSURES BY MEMBERS AND OFFICERS

There were no disclosures by Members or Officers.

189. DISCLOSURES OF LOBBYING

All Committee Members had been lobbied on Item 17 – Local Plan Review Update.

190. EXEMPT ITEMS

RESOLVED: That all items be taken in public as proposed.

191. MINUTES OF THE MEETING HELD ON 8 FEBRUARY 2022

RESOLVED: That the Minutes of the meeting held on 8 February 2022 be approved as a correct record and signed.

192. PRESENTATION OF PETITIONS

There were no petitions.

193. QUESTION AND ANSWER SESSION FOR MEMBERS OF THE PUBLIC

There were no questions from members of the public.

194. QUESTIONS FROM MEMBERS TO THE CHAIRMAN

There were no questions from Members to the Chairman.

195. COMMITTEE WORK PROGRAMME

It was stated that the bi-annual update on the Section 106 spend-by dates would be carried forward to the next municipal year.

RESOLVED: That the Committee Work Programme be noted.

196. REPORTS OF OUTSIDE BODIES

There were no reports of Outside Bodies.

197. LOCAL PLAN REVIEW UPDATE

The Strategic Planning Manager introduced the report and drew particular attention to the three ongoing workstreams as part of the Local Plan Review (LPR); the Main Modifications, Duty to Cooperate and Statements of Common Ground (SoCG) and the wider evidence base. The former would include changes proposed by the Local Planning Authority to accompany the LPRs' submission, alongside the latest SoCG, to be considered at the Committee's next meeting.

The wider evidence base would support the strategic proposals of the Heathlands and Lidsing Garden Communities and the Invicta Barracks site, and the production of the supporting supplementary planning documents. The updated evidence would include transport modelling runs.

The submission of the Regulation 19 documents had been agreed by Council on 6 October 2021.

RESOLVED: That the report be noted.

198. <u>3RD QUARTER FINANCIAL UPDATE & PERFORMANCE MONITORING</u> REPORT

The Director of Finance and Business Improvement introduced the report and stated that there was a favourable variance of £385,000 within the revenue budget. The income generated through planning applications and building control services was referenced. There had been reduced income generated from pay and display car parks, however the income generated through parking enforcement had increased.

The £355,000 overspend associated with the Local Plan Review (LPR) would be met through the Corporate Contingency Fund, as previously agreed by the Committee. The future funding arrangements for the LPR as recently agreed by full Council were referenced.

The 'Processing of Planning Applications: Major and Minor applications' had missed the target by a small margin. An update on the actions within the Committee's remit as part of the Recovery and Renewal plan was provided.

RESOLVED: That

- 1. The Revenue position as at the end of Quarter 3 for 2021/22, including the actions being taken or proposed to improve the position, where significant variances have been identified, be noted;
- 2. The Capital position at the end of Quarter 3 be noted;
- 3. The Performance position as at Quarter 3 for 2021/22, including the actions being taken or proposed to improve the position, where significant issues have been identified, be noted; and
- 4. The Recovery and Renewal Update be noted

199. WORKING WITH THE MAIDSTONE CAMPAIGN FOR CYCLING FORUM (MCCF)

The Head of Planning and Development introduced the report and stated that the preferred method of engagement between the Council and the Maidstone Cycle Campaign Forum was through the existing reporting mechanism available to Outside Body Representatives.

RESOLVED: That engagement between the Council and the Maidstone Cycle Campaign Forum take place through the normal Council Outside Body mechanism available.

200. UPDATED S.106 SPEND BY DATE

The CIL Project Officer introduced the report and stated that a total of £469, 000 had been collected through 15 developer contributions across 14 separate Section 106 agreements.

The contributions were ranked by spend by date within appendix 1 to the report. For the projects coded in red, the Council had met with the infrastructure providers to request an update on the respective projects' commencement alongside a commitment to spend the Section 106 monies. It was made clear that the providers would lose the money if it remained unused. The meetings had led to a better understanding between the two parties, as for example, the Clinical Commissioning Group and Maidstone Parks would not request the money until a scheme had commenced. It was noted that Section 106 monies could not always be spent within the agreed time frame, with projects and priorities often subject to change.

In response to questions, the Head of Planning and Development explained that the Maidstone East and Sutton Valence Medical Centres from the CCG were future projects, known as 'pipeline projects', and had been included for information purposes. The Officers were thanked for the work undertaken.

RESOLVED: That the report be noted.

201. **DURATION OF MEETING**

6.30 p.m. to 6.53 p.m.

2021/22 WORK PROGRAMME

	Committee	Month	Origin	CLT to clear	Lead	Report Author
Local Plan Review Update	SPI	12-Apr-22	Officer Update		Phil Coyne/Rob Jarman	Mark Egerton
Refresh of the Council's Air Quality Management Area and Air Quality Action Plan	SPI	ТВС	Officer Update		John Littlemore	Tracey Beattie
Conservation Area Appraisal and Management Plan Update	SPI	ТВС	Officer Update		Rob Jarman	Deanne Cunningham/Jeremy
Update Report on the Maidstone Strategic Infrastructure Working Group	SPI	ТВС	Committee Request		Alison Broom	Alison Broom
National Bus Strategy	SPI	ТВС	Cllr Request		U/K	U/K
Overview of the Draft Building Safety Bill and the Implications for the Council	SPI	ТВС	Officer Update		William Cornall	Robert Wiseman
Report on the Use of Section 106 Monies around Lockmeadow (title tbc)	SPI	ТВС	Officer Update		U/K	U/K
Update on the Potential Procurement of a Cycle and/or E-Scooter Hire Operator within the Borough	SPI	ТВС	Officer Update		Wiliam Cornall	Alex Wells
Virtual Permit Management - Visitor Permits	SPI	ТВС	Officer Update		Jeff Kitson	Alex Wells
First Homes	SPI	ТВС	Officer Update		William Cornall/Rob Jarman	ТВС
Updating the Community Infrastructure Levy Charging Schedule	SPI	ТВС	Officer Update		Philip Coyne/Rob Jarman	Helen Smith

Agenda Item 12

STRATEGIC PLANNING AND INFRASTRUCTURE COMMITTEE

21 March 2022

Local Plan Review Update and Requirements to Submission

Final Decision-Maker	Strategic Planning and Infrastructure Committee
Lead Head of Service	Philip Coyne (Interim Director of the Local Plan Review) and Rob Jarman (Head of Planning and Development)
Lead Officer and Report Author	Mark Egerton (Strategic Planning Manager)
Classification	Public Report with Exempt Appendix.
	Exempt Appendix: Appendix 1: Working Draft Statements of Common Ground with adjacent authorities and other key bodies.
	This appendix contains exempt information as classified in paragraph 3 of Part 1 of Schedule 12A to the Local Government Act 1972 in that it contains information relating to the financial or business affairs of any particular person (including the authority holding that information).
	The public interest in maintaining this exemption outweighs the public interest in its disclosure. The Statements of Common Ground are working draft documents and contain sensitive cross boundary matters. The working draft documents contain information affecting the business affairs of other authorities and key bodies.
	It is intended to publish the Statements of Common Ground as part of the Regulation 22 Submission of the Local Plan Review documents once agreement has been received from neighbouring authorities and relevant prescribed bodies.
Wards affected	All

Executive Summary

Submission of the Local Plan Review documents was agreed by Full Council on the 6th October 2021. Delegated authority was also given to the Strategic Planning and

Infrastructure Committee to agree a schedule of proposed Main Modifications. There are, however, three primary areas of work to be considered as the Local Planning Authority moves towards submission at the end of March 2022. The work areas are 1. Updated evidence 2. New and updated draft Statements of Common Ground 3. Proposed Main Modifications to the Local Plan Review documents. This report provides this committee with information regarding these three work areas, as well as setting out the next steps as the work towards submission continues.

Purpose of Report

The matters covered in this report are for decision and noting

This report makes the following recommendations to this Committee:

- 1. That the list of documents within the updated evidence provided as background documents to this report are noted
- 2. That the draft Statements of Common Ground attached as exempt Appendix 1 are agreed
- 3. That the proposed Main Modifications attached as Appendix 2 to this report are approved, in order that they may be submitted with the Local Plan Review Draft for Submission document and associated Policies Map to the Secretary of State for Levelling Up, Housing and Communities.

Timetable				
Meeting	Date			
Strategic Planning and Infrastructure Committee	21 March 2022			

Local Plan Review Update and Requirements to Submission

1. CROSS-CUTTING ISSUES AND IMPLICATIONS

Issue	Implications	Sign-off
Impact on Corporate Priorities	 The four Strategic Plan objectives are: Embracing Growth and Enabling Infrastructure Safe, Clean and Green Homes and Communities A Thriving Place Accepting the recommendations will materially improve the Council's ability to achieve each of the corporate priorities.	Phil Coyne (Interim Local Plan Review Director)
Cross Cutting Objectives	 The four cross-cutting objectives are: Heritage is Respected Health Inequalities are Addressed and Reduced Deprivation and Social Mobility is Improved Biodiversity and Environmental Sustainability is respected Accepting the recommendations will materially improve the Council's ability to achieve each of the cross-cutting objectives.	Phil Coyne (Interim Local Plan Review Director)
Risk Management	There are legal compliance requirements, notably the Local Development Scheme, Duty to Co-operate and Statement of Community Involvement. A Sustainability Appraisal Process (including Strategic Environmental Assessment) and Habitat Regulations Assessment process is also ongoing for the Local Plan Review. There are also 4 tests of 'soundness': - 1. Positively prepared 2. Justified 3. Effective 4. Consistent with national policy.	Phil Coyne (Interim Local Plan Review Director)

	The Local Plan Review is taking account of all of these matters.	
Financial	Funding has been set aside for the Local Plan Review. This includes funding for the specific work described in this report	[Section 151 Officer & Finance Team]
Staffing	We will deliver the recommendations with our current staffing.	Phil Coyne (Interim Local Plan Review Director)
Legal	Acting on the recommendations is within the Council's powers as set out in the Planning and Compulsory Purchase Act 2004 (as amended), The Town & Country Planning (Local Planning) (England) Regulations 2012 (as amended) and the Environmental Assessment of Plans and Programmes Regulations 2004 (as amended). The Regulation 19 consultation document has had legal input during its preparation.	Russell Fitzpatrick MKLS (Planning) Team Leader
Privacy and Data Protection	Accepting the recommendations will increase the volume of data held by the Council. We will hold that data in line with our retention schedules. All responses will be anonymised before publication.	Policy and Information Team
Equalities	A separate, equalities impact assessment has been undertaken for the Local Plan Review. This is a live document that will be revisited at various stages of the review and a further iteration will occur in response to the Equalities and Communities Officer consultation proposed in this report.	Equalities and Communities Officer
Public Health	We recognise that the recommendations will have a positive impact on population health or that of individuals.	[Public Health Officer]
Crime and Disorder	We recognise that the recommendations will have, or have the potential to have, a positive impact on population health or that of individuals.	Phil Coyne (Interim Local Plan Review Director)
Procurement	 Procurement exercises have taken place throughout the production of the Local Plan Review in line with financial 	Phil Coyne (Interim Local Plan

	procedure rules.	Review Director) & Section 151 Officer]
Biodiversity and Climate Change	The implications of this report on biodiversity and climate change have been considered and accepting the recommendations aligns with associated actions of the Biodiversity and Climate Change Action Plan	James Wilderspin Biodiversity and Climate Change Manager

2. INTRODUCTION AND BACKGROUND

- 2.1 At its 6th October 2021 meeting, Full Council agreed, amongst other matters, the submission of the Local Plan Review documents to the Secretary of State for Levelling Up, Housing and Communities (SoS) for examination under Section 20 of the Planning and Compulsory Purchase Act 2004 (as amended). Delegated authority was also given to the Strategic Planning and Infrastructure Committee to agree a schedule of proposed Main Modifications (which this Committee believe to be acceptable arising from the Regulation 19 consultation responses) to be submitted with the Local Plan Review Draft for Submission document and associated Policies Map to the SoS. These proposed Main Modifications have arisen from the Regulation 19 public consultation on the Draft for Submission documents that took place between the 29th October 2021 and 12th December 2021. The Main Modifications are not minor changes, such as typographical or graphical adjustments. They would be proposed by the Local Planning Authority on the basis that they would help the Local Plan Review documents to overcome issues of soundness and legal and procedural compliance at Independent Examination.
- 2.2 Officers have now analysed the duly made representations to identify the main objections questioning the soundness of the Local Plan Review documents; to assess whether these objections highlight issues which may undermine their overall soundness; and to decide whether it is necessary and/or appropriate to recommend changes to the Inspector as a result of these, at this time. Approximately 2,260 duly made representations were received to that Regulation 19 consultation.
- 2.3 In terms of proposed strategic allocations in the Plan, the overall majority (in the region of 1,000) of representations received were made on the Lidsing Garden Community proposal. A large number of representations have also been made on Heathlands Garden Community proposal and, to a lesser extent, the continued inclusion of the Invicta Barracks site as previously agreed and carried forward from the 2017 Adopted Local Plan.
- 2.4 Invicta Barracks has been subject of an increased number of representations compared to the Regulation 18 Preferred Approaches consultation. These have included concerns around the scale of development and the provision of infrastructure.

- 2.5 The majority of representations seek to highlight specific concerns in relation to the garden community proposals, with a particular focus on landscape impacts (including the impact on the Kent Downs Area of Outstanding Natural Beauty), transport impacts (including provision of transport infrastructure and need for mitigations), and infrastructure requirements.
- 2.6 For Lidsing, there remains a particular concern in relation to the principle of development in the Capstone Valley (albeit that recent appeal decisions on the Medway side of the border have not supported this principle), the impacts on nearby communities and infrastructure within Medway's administrative area. It should also be noted that the Local Plan Review seeks to establish the principle of these proposals, with further, more detailed work to be undertaken by way of Supplementary Documents on the Invicta, Lidsing and Heathlands schemes. Planning applications will then still be required thereafter.
- 2.7 Comments have raised various other matters including the amount of housing proposed. This has included the view that too much housing is being proposed, from some local residents and the view that further sites should be included, from some within the development industry. Concerns have also been raised regarding the impact of growth on the environment. These concerns have been reflected overall regarding the site allocations, where comments also focussed on Infrastructure, transport and congestion, landscape impact and environmental impact.
- 2.8 In addition, representations also referred to matters such as the Duty to Cooperate, questioning whether this duty had been fulfilled. A number of these representations were from the development industry.
- 2.9 A detailed summary of the representations, including the main issues raised and the Council's responses, is contained within the Consultation Statement. This statement is included within the evidence base that is summarised below and include as background documents here https://drive.google.com/drive/folders/1 rqyk7cQWzWL9Zj7JtA4hUF85572L eMS?usp=sharing
- 2.10 Following processing and analysis of these representations, including redaction of personal details, the individual representations have been published on the Council's Local Plan Review webpages and are available here https://maidstone.objective.co.uk/kse/. These representations will also be included within the submission documents to be submitted to the Secretary of State, for Independent Examination. The Local Planning Authority also received representations that were not duly made, or were withdrawn, for example. These representations will also be forwarded to the examining Inspector.
- 2.11 Following submission, the Inspector will determine if the Local Plan Review documents have been prepared in accordance with legal and procedural requirements ('legality') and whether they are sound. Plans are 'sound' if they are:

- a) **Positively prepared** providing a strategy which, as a minimum, seeks to meet the area's objectively assessed needs; and is informed by agreements with other authorities, so that unmet need from neighbouring areas is accommodated where it is practical to do so and is consistent with achieving sustainable development;
- b) **Justified** an appropriate strategy, taking into account the reasonable alternatives, and based on proportionate evidence;
- c) Effective deliverable over the plan period, and based on effective joint working on cross-boundary strategic matters that have been dealt with rather than deferred, as evidenced by the statement of common ground; and
- d) **Consistent with national policy** enabling the delivery of sustainable development in accordance with the policies in this Framework and other statements of national planning policy, where relevant.
- 2.12 Finally, the Inspector must examine whether, in the preparation of the Local Plan Review, the Council has complied with the Duty to Co-operate, which requires the Council to demonstrate that it has met its obligations to engage constructively, actively and in an on-going way with neighbouring and partner authorities in respect of strategic matters that cross administrative boundaries. Non-compliance with the Duty to Co-operate cannot be rectified through the examination process and would result in withdrawal of the Plan. Indeed, this is certainly a common issue, with nearby boroughs Sevenoaks and Tonbridge and Malling being some of those in south east England who have fallen fowl of the requirements.

Updates to the Evidence Base

2.13 The evidence base for the Local Plan Review is constantly under review and has been updated at various key stages of production. Updates to certain components of the evidence base have also taken place following the Regulation 19 consultation and these are set out as background documents to this report, which are summarised below and available here – https://drive.google.com/drive/folders/1 rqyk7cQWzWL9Zj7JtA4hUF85572L eMS?usp=sharing

Infrastructure Delivery Plan

- 2.14 This includes updates to terminology and references, as well as links to the most up to date documents. It includes updates to costs and requirements as advised by infrastructure providers. It also highlights the significant scale of infrastructure to be delivered by both Lidsing and Heathlands Garden Communities.
- 2.15 The two Garden Communities will deliver significant benefit to their immediate localities as well as the wider borough. Such wider benefits include new highways infrastructure, a rail station, a country park at Heathlands, and significant employment opportunities at Lidsing.

Kent Downs Area of Outstanding Natural Beauty (AONB) Mitigation Paper

2.16 This paper has been produced following representations from Natural England and the Kent Downs AONB Unit. It provides context and information regarding the approach that the Local Plan Review Spatial Strategy has taken regarding the ways in which impacts are being minimised.

Viability Assessment

2.17 No change of approach has been required. However, there are two appendices where inaccuracies have been identified regarding employment and retail matters. The update rectifies these inaccuracies.

Consultation Statement

2.18 The previous iteration of the Consultation Statement has been updated to account for the Regulation 19 consultation itself and the responses received. This includes a summary of the main issues raised and the Council's response to those issues.

Duty to Cooperate Statement

2.19 Maidstone Borough Council, as Local Planning Authority, has been engaged in ongoing, active and effective duty to cooperate with neighbouring authorities and other relevant prescribed bodies. This document is a Regulatory requirement and illustrates the work that has been undertaken by the Local Planning Authority in meetings its obligations under the Duty to Cooperate. It provides an update to the Statement that was published as part of the Regulation 19 stage of the Local Plan Review. A record of duty to co-operate meetings has been published on our website and is updated on a regular basis as discussions continue. These meetings inform the Statements of Common Ground which is considered in the next section of this report.

Habitat Regulations Assessment Interim Update

- 2.20 This update reflects the latest position following comments received from Natural England. The update considers the air quality impacts on the North Downs Woodland Special Area of Conservation and revised evidence to support the delivery of development in the Stour catchment.
- 2.21 At the time of writing this report, feedback had yet to be received from Natural England and therefore this Addendum will be provided as an urgent update to committee.

Transport Modelling – Additional Modelling Inputs Run to 2037

2.22 This updates evidence that was released prior to the Regulation 19 consultation regarding the stage 2 (forecast) transport modelling. This update removes the Binbury Park planning application proposals (in terms of development housing and employment figures but also associated highway improvement schemes), which does not form part of the Local Plan

Review. It also updates inputs to the reference case to facilitate comparison with the baseline. The emerging findings demonstrate further investigations into future interventions and mitigations as likely recommendations by the highway authority on key network corridors and junctions. The evidence produced is iterative and will continue to be developed for strategic sites through the Supplementary Planning Documents and through the planning application process.

Transport Modelling - Additional Modelling Inputs Run to 2050

2.23 This also updates evidence that was released prior to the Regulation 19 consultation regarding the stage 2 transport modelling. This update extends the time horizon of the modelling to 2050 in order that the full implications of the garden community proposals may be assessed. The emerging findings demonstrate similar trends to 2037 but with further deterioration at junctions as would be expected without the identification of further scheme delivery. Further investigations into future interventions and mitigations as likely recommendations by the highway authority on key network corridors and junctions. The evidence produced is iterative and will continue to be developed for strategic sites through the Supplementary Planning Documents and through the planning application process. Both the 2037 and 2050 modelling runs have been merged into a single evidence base document.

Invicta Barracks Specialist Studies

2.24 To support the development proposals for this site, the promoter has released additional information. This includes a position statement, detailed background work in relation to site conditions, topography, development constraints, areas for protection and potential development quantums in particular parts of the site.

Heathlands Garden Community Specialist Studies

2.25 To support the development proposals for this site, the promoter is preparing additional information in relation to key matters such as dealing with the mitigation of impacts upon the AONB, the commissioning of further work around a proposed new railway station, transport impacts and work required going forward to ensure adequate mitigation of these impacts. Additional work is also ongoing in relation to dealing with minerals allocations on the site and the impacts of dealing with Natural England guidance around nitrate and phosphate levels in the River Stour, although it is accepted that the way this will be mitigated may well change in the period between the examination in public of the Plan and the commencement of development on site.

Lidsing Garden Community Specialist Studies

2.26 To support the development proposals for this site, the promoter has released additional information around key requirements such as the options for providing a new link from Junction 4 of the M2 Motorway and the detail of potential solutions to land ownership issues in providing a satisfactory internal road layout and local connectivity. In addition, the

promoter has commissioned work to deal with options for mitigating the impacts on the Area of Outstanding Natural Beauty.

Duty to Cooperate - Statements of Common Ground

- 2.27 Maidstone Borough Council, as Local Planning Authority, has been engaged in ongoing, active and effective duty to cooperate with neighbouring authorities and other relevant prescribed bodies. As noted in the above section of the report, this is summarised in an updated Duty to Cooperate Statement.
- 2.28 A Statement of Common Ground (SoCG) for each neighbouring authority and relevant prescribed body will be provided in the appendix to the updated Duty to Cooperate Statement.
- 2.29 Previous, working drafts of the SoCG were published at the Regulation 19 stage of the Local Plan Review. As a result of the representations received at the Regulation 19 consultation and subsequent ongoing engagement, the SoCGs have again been revisited and are provided as Exempt Appendix 1, for agreeing. Given that the SoCGs are draft documents, they still contain various tracked changes and dialogue that is ongoing between officers.
- 2.30 In addition to the above SoCGs, new SoCGs are being progressed with the promoters of the Heathlands Garden Community allocation and The North Downs AONB Unit. A specific SoCG is also being progressed with KCC Minerals and Waste and the Heathlands Garden Community promoters concerning mineral extraction and remediation.
- 2.31 In accordance with the protocol agreed by this Committee, it is intended for the SoCGs to be finalised and signed off following this committee in order that they may form part of the submission documents. Whilst attached as Exempt Appendices, the SoCGs are summarised below.
- 2.32 Kent County Council (KCC) MBC and KCC are working to progress matters in the draft SoCG. Because of the range of topics covered by the statement with KCC, there remains some outstanding matters which, at the time of writing this report, were still being worked through between the two authorities. Outstanding matters include education, along with transport and air quality, and MBC and KCC have ongoing dialogue to achieve agreement on these issues. Resolution of these matters is close, and will be finalised before submission of the plan to the Secretary of State. Discussions are also ongoing regarding the final wording of the approach to the Leeds Langley corridor.
- 2.33 Additionally, the revised statement sets out where main modifications have been suggested in response to comments arising from the KCC representations made at regulation 19 stage.
- 2.34 Medway Council The SoCG has been updated and is currently under review by Medway Council.

- 2.35 Swale Borough Council Only minor changes such as updates to plan status and dates have been made to the draft statement of common ground which was brought before this committee in October 2021.
- 2.36 Ashford Borough Council (ABC) have agreed the draft SoCG. Updates since the SoCG was brought before this committee in October 2021 are minor in nature, and reflect updates to the plan status and dates.
- 2.37 Tonbridge and Malling Borough Council (TMBC) The SoCG has been subject to minor revisions and has been sent to TMBC for review. It is expected that the revised SoCG will be provided as an urgent update.
- 2.38 Tunbridge Wells Borough Council (TWBC) MBC and TWBC have a signed statement of common ground which was agreed in October 2021.
- 2.39 Highways England/National Highways (HE) Updates to the SoCG between the NH and MBC have been made to reflect the updated evidence base and need to further engagement between the bodies. Specifically further work is needed between the bodies with regards to key infrastructure improvements to mitigate the spatial strategy.
- 2.40 Network Rail (NR) Updates to the SoCG have been made to reflect updates to the evidence base and further work being undertaken with regards the Heathlands Garden Community rail connection.
- 2.41 Natural England A draft SoCG was brought before committee in October 2021, and this draft updates the statement to reflect comments received by MBC on its Regulation 19 consultation from Natural England. The principal issues of concern in the SoCG are air quality modelling in relation to the North Downs Woodland SAC, nutrient neutrality in the river Stour, and the AONB and its setting. The SoCG sets out the steps MBC has taken to address the main comments raised and is in draft format pending updated evidence. This will be provided as an Urgent Update.
- 2.42 Southern Water (SW) A SoCG was developed between MBC and Southern Water to tackle to the wastewater treatment issues in the Borough especially the strategic issue of the impact of nutrient neutrality in the River Stour. The SoCG concludes that both bodies will continue to work together to resolved the nutrient neutrality issues in the River Stour and that the overall spatial strategy proposed by the LPR can be accommodated by the wastewater network and the infrastructure interventions outlined in the IDP are appropriate.
- 2.43 Environment Agency The SoCG agreed at the SPI committee in October 2021 has undergone minor updates to include reference to the policy requirement to limit water use to 110l per person per day.
- 2.44 Kent Downs AONB Unit Following comments received from the Kent Downs AONB Unit a SoCG has been developed between MBC and them. It seeks to pick up on the work to date around discussions on the impacts that the spatial strategy may have on the AONB and a way forward.

2.45 Heathlands Garden Community Promoters – Since the publication of SoCG's at the committee in September 2021, it has been agreed that a SoCG be drafted between MBC and the promoters of Heathlands. The SoCG ensures that the interests of all parties are protected while demonstrating commitment from all parties to the emerging scheme.

Main Modifications

- 2.46 Officers have reviewed the Regulation 19 consultation representations to identify the main issues raised and to establish whether they undermine the overall soundness of the Local Plan Review documents or raise any concerns as to 'legality' of the Plan. Consideration has also been given to whether it is necessary and/or appropriate to recommend changes at this time. For clarity, the Local Planning Authority cannot make main modifications following the Regulation 19 public consultation (this is a matter solely in the purview of the Local Plan Inspector). The Local Planning Authority is simply putting forward proposed Main Modifications that will subsequently be considered by an Independent Inspector appointed by the Secretary of State at the Independent Examination. If the Inspector considers they are necessary for soundness or legal and procedural compliance, the Inspector will recommend those modifications as Main Modifications.
- 2.47 There will be various minor changes to the Local Plan Review documents that will be inconsequential to the soundness or 'legality' of the documents. These changes can be made by the Local Planning Authority prior to adoption of Local Plan Review documents. Whilst there is no explanation in national policy or guidance of what might reasonably be categorised as an additional/'minor' modification, it is generally accepted that the correction of typos and the updating of document titles, dates and the like can be made as additional/'minor' modifications. It is also possible that the addition of contextual material could fall into this category. However, any change that directly affects a plan policy or affects how it would be applied will almost certainly not be an additional/'minor' modification. The purpose of this section of the report is to focus on proposed 'Main Modifications'.
- 2.48 The Main Modifications would be proposed by the Local Planning Authority on the basis that they would help the Local Plan Review documents to be found sound and legally compliant at Independent Examination. The proposed Main Modifications are provided as Appendix 2. It should be noted that Main Modifications are material changes that may affect the soundness (or 'legality') of the Local Plan Review documents.
- 2.49 Most of the Main Modifications are relatively straightforward and represent opportunities to clarify the Local Planning Authority's position with regard to specific matters. The following paragraphs provide a summary of the Main Modifications.
- 2.50 Chapter 1 (Introduction) no Main Modifications proposed.
- 2.51 <u>Chapter 2 (Introduction to the Maidstone Borough Local Plan Review)</u> one Main Modification is proposed to clarify the role of the Marine Management Organisation.

- 2.52 <u>Chapter 3 (Spatial Portrait and Key Local Issues)</u> no Main Modifications proposed.
- 2.53 <u>Chapter 4 (Spatial Vision and Objectives)</u> Main Modifications primarily focus on clarifying text. This includes reflecting the requirements of the National Planning Policy Framework and has regard to representations made by Natural England and the Environment Agency, for example.
- 2.54 <u>Chapter 5 (The Borough Spatial Strategy)</u> In the main, there are no significant changes proposed to this chapter. However, there one Main Modification clarifying a specific point on housing provision following representations from the development industry.
- 2.55 <u>Chapter 6 (Spatial Strategic Policies)</u> –There are Main Modifications proposed to the Policies for Heathlands, Lidsing and Invicta Barracks in order that there is greater clarity regarding the expectations of the Local Planning Authority regarding the delivery of housing and other forms of development, as well as the timings of infrastructure. This is to address various representations that sought greater clarity and certainty regarding the delivery of these schemes. Main Modifications are also proposed to the safeguarding requirements for the Leeds Langley Corridor. This includes refinement of the safeguarded area and providing additional detail regarding minor developments, in light of representations received, including from the development industry and local residents.
- 2.56 Amendments are proposed to some of the Rural Service Centre and Larger Village policies. For example, in Coxheath the policy is clarified by solely referring to Greensand Health Centre, following comments from the CCG.
- 2.57 Another example is the villages of Headcorn, Staplehurst, Yalding and Marden, where the policy update inserting requirements around Ecological Impact Assessments on the River Buelt in response comments received from the Environment Agency.
- 2.58 There is also a settlement boundary clarification for Marden. In Sutton Valence, while the residential unit number remains, the Haven Farm site area is increased to enable provision of a health facility. In Yalding, the Policy is clarified to refer to land North of Kenwood Road only following the consultation. In Coxheath, concerns over the coalescence of Coxheath and Loose/ Linton have resulted in a reversion back to land at Forstal Ln as previously included in the Reg18b version of the Plan.
- 2.59 <u>Chapter 7 (Thematic Strategic Policies)</u> In respect of the housing policies, the main change is to the affordable housing policy. This includes a clearer requirement for affordable housing within the low value zone and for brownfield development in the mid value zone, as well as clarification of the requirements for First Homes. There is also clarification around provision of evidence of engagement with affordable housing providers. These changes reflect various representations seeking greater certainty around this policy.
- 2.60 The proposed Main Modifications also seek to make clear that the adopted policies for Woodcut Farm, Syngenta and King Street sites will continue to

- apply and are not subject to changes. There is, however, additional context provided for both Woodcut Farm and Syngenta sites in terms reference to approved planning permissions at both locations. There is also clarification around the floorspace requirements for specific schemes.
- 2.61 Transport and infrastructure policies are subject to various comparatively minor changes. For example, clarification is provided around what is meant by bus prioritisation along the A274 Sutton Road and the other Maidstone Integrated Package schemes are added, following representations from Kent County Council, for example. There is also clarification around infrastructure provision, including reference to potentially using infrastructure funding towards priorities not listed, following representation from Kent Police. Reference to the Infrastructure Funding Statement is also added, for example.
- 2.62 Following representations from Natural England, for example, there are various Main Modifications to strengthen the Natural Environment Policy (LPRSP14A). For example, Main Modifications are proposed to reference an agreed mitigation strategy for wastewater affecting Stodmarsh protected area. This also includes reference to the Design and Sustainability DPD is also provided and requirements to protect soil from degradation have been added. Additionally, the requirement for biodiversity net gain has been amended to align with clarifications brought about in national policy. Updates to the Climate Change policy LPRSP14(C) also seek to provide clarity regarding qualifying developments and water consumption requirements to bring the wording in line with national standards, following various representations including from developers.
- 2.63 <u>Chapter 8 (Detailed Site Allocation Policies)</u> Changes made in this Chapter follow from the changes to the Strategic Spatial policies contained in Chapter 6. This includes updating for the aforementioned sites in Sutton Valence, Coxheath and Yalding, as well as the removal of prescriptive employment/retail floorspace requirements at Maidstone Riverside from this policy.
- 2.64 <u>Chapter 9 (Development Management Policies)</u> Main Modifications removing references to Park and Ride are required following the closure of this facility and this will include removal of Policy LPRTRA3. There is also a Main Modification, for example, seeking to place KCC parking standards as an appendix within the LPR main document, as these are currently being reviewed.
- 2.65 Following a representation from Sports England, requirements to comply with relevant sections of the NPPF and Sports England policy have also been proposed. There are also clarifications around heritage assessment requirements, for example, following representations including from Historic England.
- 2.66 Chapter 10 (Monitoring and Review) No modifications proposed
- 2.67 Chapter 11 (Appendices) No modifications proposed

2.68 <u>Policies Map</u> – Changes to the Policies Map largely reflect changes made in Chapters 6 and 8.

Next Steps

- 2.69 Submission of the Local Plan Review documents is scheduled to take place at the end of March 2022. This will include the Regulation 19 Draft for Submission (and Policies Map) documents and the associated evidence base and supporting documents. The evidence base will include plan-wide assessments such as Sustainability Appraisal and viability assessment, as well as topic papers and specialist studies. All of which are published on the Local Plan Review webpages.
- 2.70 Subject to agreement to the recommendations made in this report, the submission documents will also include the updated evidence, Statements of Common Ground and proposed Main Modifications.
- 2.71 At submission, there are a series of requirements that the Local Planning Authority must comply with. This includes, providing the above documents in electronic form and selected documents in paper form, and a statement summarising various matters associated with consultations undertaken under Regulations 18 and 19.
- 2.72 As soon as possible after submission, there are further requirements that the Local Planning Authority must comply with. These include making the Local Plan Review documents available in the borough libraries (the Link remains closed), making the Local Plan Review documents and supporting documents available, and sending out notifications to particular bodies and those who asked to be notified, as well as those on the LDF consultation database. The website will also be updated and public notice released.
- 2.73 Following submission, a Planning Inspector is appointed by the Secretary of State to undertake an Independent Examination of the Local Plan Review documents. This is normally structured via a series of 'matters, issues and questions' that commence shortly after submission and will then lead into the examination hearings themselves.
- 2.74 The examination will focus on the test of soundness mentioned earlier in this report, as well as matters of legal and procedural compliance. As the Local Plan Review progresses through the examination process, proposed Main Modifications will be considered and further Main Modifications generated. These are then consolidated and subject to consultation prior to the Inspector issuing their report.
- 2.75 The above process is led by the Inspector who may require further information, evidence, clarifications and justifications to be produced on short notice. Officers will respond to such requests and keep Members appraised by way of updates to this Committee.

3. AVAILABLE OPTIONS

- 3.1 Option 1 The list of documents within the evidence base are for noting and no decision is required by this Committee.
- 3.2 Option 2a The draft Statements of Common Ground (Exempt Appendix 1) are agreed. This would allow the Statements of Common Ground to be finalised and signed, in accordance with he agreed protocol in order that they may be added to the Local Plan Review documents for submission.
- 3.3 Option 2b Not to agree the draft Statements of Common Ground (Exempt Appendix 1). The Statements of Common Ground are considered necessary to help demonstrate that the Duty to Cooperate has been fulfilled by the Local Planning Authority. Not agreeing them would mean they would not be considered by the examining Inspector, placing increased risk on the outcome of the Local Plan Review examination.
- 3.4 Option 3a To approve the proposed Main Modifications attached as Appendix 2 to this report, in order that they may be added to the Local Plan Review documents for submission. The proposed Main Modifications are considered necessary to assist with the soundness (and legal and procedural compliance) of the Local Plan Review documents and submission of the proposed Main Modifications would mean they would be considered by the examining Inspector in conjunction with the Local Plan Review documents themselves.
- 3.5 Option 3b –Not to approve the proposed Main Modifications attached as Appendix 2 to this report. The proposed Main Modifications are considered necessary to assist with the soundness (and legal and procedural compliance) of the Local Plan Review documents and to not submit them with the other submission documents would mean they would not be considered by the examining Inspector, placing increased risk on the outcome of the Local Plan Review examination.

4. PREFERRED OPTION AND REASONS FOR RECOMMENDATIONS

- 4.1 Option 2a is recommended. This would allow the Statements of Common Ground to be finalised and signed, in accordance with he agreed protocol in order that they may be added to the Local Plan Review documents for submission. To not agree them would mean they would not be considered by the examining Inspector, placing increased risk on the outcome of the Local Plan Review examination.
- 4.2 Option 3a is recommended. The proposed Main Modifications are considered necessary to assist with the soundness (and legal compliance) of the Local Plan Review documents and submission of the proposed Main Modifications would mean they would be considered by the examining Inspector in conjunction with the Local Plan Review documents themselves. To not submit the proposed Main Modifications would place increased risk on the outcome of the Local Plan Review examination.

5. RISK

5.1 The risks associated with these proposals, including the risks if the Council does not act as recommended, have been considered in line with the Council's Risk Management Framework. We are satisfied that the risks associated area within the Council's risk appetite and will be managed as per the Policy.

6. NEXT STEPS: COMMUNICATION AND IMPLEMENTATION OF THE DECISION

- 6.1 As noted previously in this report, submission of the Local Plan Review documents is scheduled to take place at the end of March 2022. This will include the Regulation 19 Draft for Submission documents and the proposed Main Modifications together with the evidence base and supporting documents. The evidence base will include plan-wide assessments such as Sustainability Appraisal and viability assessment, as well as topic papers and specialist studies
- 6.2 Subject to agreement to the recommendations made in this report, the submission documents will also include the updated evidence, Statements of Common Ground and proposed Main Modifications.

7. REPORT APPENDICES

The following documents are to be published with this report and form part of the report:

- Exempt Appendix 1: Draft Statements of Common Ground
- Appendix 2: Proposed Main Modifications to the Local Plan Review documents

8. BACKGROUND PAPERS

Each of the evidence documents noted above in this report are available by following this link -

https://drive.google.com/drive/folders/1_rqyk7cQWzWL9Zj7JtA4hUF85572LeMS?usp=sharing

Proposed Main Modifications for the Local Plan Review

Number	Policy/paragraph	Change proposed
Foreword	- None	
Chapter 1	- General introduction - None	
Chapter 2	- Introduction to the LPR	
	Para 2.10	2.11 The Marine Management Organisation has produced a South East Marine Plan. Under the Marine and Coastal Access Act, any relevant authorisation or enforcement decisions must be made in accordance with the marine plan. Any other decisions which may impact the marine area must also have regard to the marine plan. The Minerals and Waste Local Plan identifies Mineral Safeguarding Areas whose purpose is to avoid the unnecessary sterilization of any mineral resources through incompatible development.
Chapter 3	- Spatial Portrait and Key Local Issue	es - None
Chapter 4	 Spatial Vision and Objectives 	
	Para 4.6	4.6 Development will have regard to safeguarding and maintaining the character of the borough's landscapes including the Kent Downs and High Weald Areas of Outstanding Natural Beauty and their settings. Great weight will be given to conserving and enhancing the Kent Downs and High Weald Areas of Outstanding Natural Beauty and their settings. Development will conserve and enhance the landscape and scenic beauty of the Kent Downs and High Weald Areas of Outstanding Natural Beauty and their settings. Development will also conserve and enhance other distinctive landscapes of local value and heritage designations whilst facilitating the economic and social well-being of these areas, including the diversification of the rural economy.
	Para 4.7	4.7 To recognise the climate change emergency by ensuring that development supports the Council's ambition of becoming a carbon neutral borough by 2030 by delivering sustainable and, where possible, low carbon growth which protects <u>and enhances</u> the boroughs natural environment
	Para 4.7	4.7Additionally, development will give high regard to protection and enhancement of biodiversity. Developers and the Council will work proactively with the sewerage service provider to ensure that any

Number	Policy/paragraph	Change proposed						
		necessary upgrades to wastewater treatment works and/or the sewer network resulting from new						
		development are	development are identified early to ensure that performance of wastewater infrastructure is not					
		diminished by the connection of new development.						
	Para 4.8	4.8 To recognise t	he biodiversity	emergency through prot	ection and e	nhancement of b	iodiversity. To	
		retain and enhance	e the characte	er and biodiversity of the e	existing greer	n and blue infrast	ructure and to	
		promote linkages	promote linkages between areas of environmental value;					
	Para 4.12	4.12 The infrastructure will support the growth projected by the Local Plan to 2031 and LPR by 203					LPR by 2037	
		with a focus on lai	rge scale devel	opments, such as proposa	als at the nev	v garden commu	nities at	
		Heathlands and Li	dsing, with an	aspiration for self-sufficie	ncy <u>and redu</u>	uction in demand	for travel on the	
		Strategic Road Ne	twork over the	e full build-out of these se	ttlements.			
Chapter 5	- The Borough Spatial Strategy							
	Para 5.8	Current allocations and permissions (Extant Supply including 2017 allocations, broad locations and other						
		extant permission	s), forecast wi	ndfall completions, and co	ontributions f	from broad locati	ions beyond the	
		2017 Plan period (Invicta Barrac	ks) have the potential to r	neet some of	f this target amo	unt <u>requirement.</u>	
Chapter 6	- Spatial Strategic Policies							
	LPRSP1 Maidstone Town Centre	Update criterion 3	- developmer	nt in the town centre will o	deliver in the	region of 3,059	2,934 new	
		homes,						
		Proposed Main M	odifications to	policy LPRSP1, criterion	3) as follows	s:		
		3) Through a coml	oination of site	e allocations, identified br	oad locations	s and the granting	g of planning	
		permissions, deve	lopment in the	e town centre will deliver	in the region	of 3,059 <u>2,934</u> n	ew homes,	
		6,169sqm of comr	mercial floorsp	ace, and 6,462sqm of reta	ail/food and	drink floorspace t	to 2037. This	
		includes the follow	ving:					
		Category	Reference	Site address	New	Commercial	Retail	
					homes	floorspace	floorspace	
						(sqm)	(sqm)	
		LP17 allocation	H1(18)	Dunning Hall (off	14	0	0	
				Fremlin Walk), Week				
				Street				
		LP17 allocation	RMX1(3)	King Street car park	0	0	700¹ <u>1,400</u>	
		Sub-total:			14	0	700	

Number	ber Policy/paragraph Change proposed						
		Opportunity site	LPRSA151	Mote Road (Permission: 20/505707/FULL)	172	1,169	0
		Opportunity site	LPRSA147	Gala Bingo & Granada House	40	TBD	TBD
		Opportunity site	LPRSA145	Len House (Permission: 20/501029/FULL)	159	0	3,612²
		Opportunity site	LPRSA148	Maidstone Riverside	650	TBD	TBD
		Opportunity site	LPRSA149	Maidstone West	201 130	0	TBD
		Sub-total:			1,222 1,151	1,169	3,612
		LPR allocation	LPRSA146	Maidstone East/ Royal Mail sorting office ³	500	5,000	2,000
		LPR allocation	LPRSA144	High Street/Medway Street ⁴	50	0	150
		Sub-total:		<u> </u>	604 <u>550</u>	5,000	2,150
		Broad location	The Mall		400	0	0
		Broad location	Office conve	ersion	119 ⁵	0	0
		Broad location	Strategy, bu House; Broa	flecting Town Centre t could include: Sessions dway; Sites on Week St, Car Park and others	700	TBD	TBD
		Sub-total:			1,219	0	0
		TOTAL:			3,059 2,934	6,169	6,462

Number	Policy/paragraph	Change proposed				
		² Permission for flexible commercial floorspace including retail, financial and professional, café or				
		restaurant, drinking establishment, offices, clinic or health centre, crèche or day nursery, gymnasium or				
		indoor recreational purposes uses				
		³ Supersedes LP17 allocation RMX1(2) Maidstone East/Royal Mail Sorting Office				
		⁴Supersedes LP17 allocation H1(13) Medway Street				
		⁵Remaining balance of the LP17 broad location figure of 350 new homes from conversion of poor				
		quality office stock. Figure from AMR 2019/20.				
		This policy will be revisited and updated to reflect the forthcoming Town Centre Strategy.				
	Para 6.47	A number of key infrastructure requirements have been identified for provision within the Maidstone urban area as set out in the policy below. There is a significant strategic need for additional secondary				
		school provision within the borough. The School of Science and Technology Valley Invicta Academy Trust				
		has recently received approval from the Department for Education for an application for free school				
		status and, subject to planning permission, funding has been provisionally secured for a scheme recently				
		opened on land adjacent to Invicta Grammar School and Valley Park School.				
	LPRSP2 (2)	Within the urban area and outside of the town centre boundary identified in policy LPRSP4, Maidstone				
		will continue to be a good place to live and work. This will be achieved by				
	LPRSP2 (4) (d) (ii)	Improvements to highway and transport infrastructure, including junction improvements, capacity improvements to parts of Bearsted Road, A229 (Royal Engineers Way), and Hermitage Ln, improved pedestrian/cycle access and bus prioritisation measures, in accordance with individual site criteria set out in policies H1(11) to H1(30);				
	SP3 (3) Final Bullet & (6)(iv)	Update practice details in consultation with CCG.				
	Para 6.66 (SP4)	h) Provide exceptional connectivity through superfast gigabit capable broadband;				
	Para 6.66 (SP4a)	Heathlands has many of the key features and is well located for the creation of a sustainable garden settlement. There is access to the road network via the A20 to the north, and rail access can be achieved along the Maidstone-Ashford rail line. It's location at the foot of the North Kent Downs will provide a very attractive setting for the new residents, but care must be taken to ensure that the potential impact on views from the Kent Downs are minimised and mitigated.				

Number	Policy/paragraph	Change proposed						
	Para 6.68	A robust Framework Masterplan is emerging, which demonstrates that there is the poter quality new settlement at this location, utilising the A20 and existing rail links as well as the quantum contributing towards a future business case for a new M20 junction.						
	LPRSP4(A) Heathlands (1) (a)	Housing completions are anticipated to commence 2029, with infrastructure being delivered in accordance with the table below;						
		<u>Phase</u>	<u>Development</u>	Indicative Complementary Infrastructure				
		Preliminaries 1 (2032)	c750 homes new Local Centre including employment offer appropriate to the early phase and location •	 North East access into development site from A20 Utilities trunking necessary relocations agreed Community engagement established and ongoing strategy in place Railway Station business case complete c35Ha open space New/ improved waste water treatment works delivered & cordon sanitaire & Nutrient Neutrality Strategy agreed. bus diversions from A20 into the site and connecting to Lenham and Charing Railway Station development commenced (or enhanced bus offer programmed) off-site A20 mitigations commenced AONB-compliant structural planting to north of the site, including "feathering" Completion of extraction of minerals from Burleigh Farm Employment land allocated Local Centre complete, including linked employment and primary school provision 				

N		•
ľ	、	J
-		Ξ
•	Y	

Number	Policy/paragraph	Change proposed		
		2 (2037)	 Min 1,400 total homes District Centre 	 Railway Station complete (or enhanced bus offer operational) New District Centre complete including principal local service offer and medical facility. NW connection onto A20, including completion of "northern loop" including in/out for A20 bus route. Ancient woodland enhancement secured AONB-compliant structural planting to north of additional development, including "feathering" Significant employment offer commenced linked to the District Centre/public transport hub Secondary school requirement established & land allocated Employment designations commenced Public Open Space to serve new homes Nutrient Neutrality mitigations delivered
		<u>3 (2042)</u>	• <u>c2,500 units total</u> •	 A town park Appropriate bus links to district centre and neighbouring villages Country Park delivered AONB-compliant structural planting to north of the site Public Open Space to serve new homes Nutrient Neutrality mitigations delivered Secondary education provision delivered as necessary

Number	Policy/paragraph	Change proposed	
		 4/5 (2047/ 2052) new Local Centre AONB-compliant structural planting Minerals extraction complete at Chapel Farm NW access opens for vehicles Public Open Space to serve new homes 	
bring the site forward c) Infrastructure will be the development present agreed phasing strated by Phasing of shall ensured the site forward and the site forward by t		 bring the site forward for development. c) Infrastructure will be delivered on a phased basis, when it is needed and as early as possible i the development process where key infrastructure is concerned, in accordance with an agreed phasing strategy; 	
	LPRSP4(A) (2) (b)	A target amount of 40% affordable housing;	
	LPRSP4(A) (3) (a)	Development of the site will adopt measures to minimise the potential for harm and maximise the potential for beneficial changes to the setting of the Kent Downs AONB, this could for example involve the use of green walls and roofs;	
	LPRSP4(A) (3) (c)	How the decelopment will present an An appropriate landscaped edge to respond to views from the Pilgrim Way within the Kent Downs AONB.	
	LPRSP4(A) (3) (f)	How The settlement will be designed to provide an appropriate relationship and connectivity to Lenham, Lenham Heath & Charing, whilst utilising existing and new linkages between the settlements;	
	LPRSP4(A) (3) (g)	Investigating how Optimise density, will be optimised particularly around the areas with the best access to the potential new railway station, District and Local centres, and high-quality open spaces.	
	LPRSP4(A) (5) (b)	Two new three form entry primary schools will be required, New primary provision totalling 7 forms of entry will be required across the site.	
	LPRSP4(A) (5) (d)	The delivery of an improved or new waste water treatment facility covering the Greater Lenham/ uppe Stour catchment, including sufficient distance being provided between the new Wastewater Treatment	

Number	Policy/paragraph	Change proposed Works and residential development, taking account of the potential need for future expansion, and		
		allow for adequate odour dispersion, on the basis of an odour assessment to be conducted in		
		<u>consultation with Southern Water</u> ;		
	LPRSP4(A)(5)	New provision g): Delivery of a new medical facility		
	LPRSP4(A) (6) (b)	Two new access connections on to the A20 will be provided to the north of the development, on forming routes which cross the Maidstone-Ashford rail line to connect with the southern part of the site.		
	LPRSP4(A) (6) (c)	A good <u>highly accessible</u> public transport facility through the site with new bus routes that provide linkages to the potential new station, or existing Lenham Station, and between the homes, District and Local Centres, Lenham secondary school, new schools and other local facilities and adjacent local areas;		
	LPRSP4(A) (6) (d)	A network of pedestrian and cycle paths throughout the site, linking the District Centre and Local Centres to the housing and employment areas, and beyond to the open countryside and to surrounding settlements, including improved access to off-site PRoWs;		
	LPRSP4(A) (6) (e)	Potential Adequate scope for connection to any new future M20 junction as a result of cumulative development between M20 Junctions 8 & 9		
	LPRSP4(A) (6)	New provision f): Routes identified as sites for potential mitigations will be subject to further assessment and will be undertaken via the Supplementary Planning Document. This will include mitigations at junctions on the A20 corridor west of the site.		
	LPRSP4(A) (7) (a)	A new country park along the Stour River <u>corridor</u> to in the south of the site;		
	LPRSP4(A) (7) (a)	(separate point) including a The creation of wetlands areas to assist with the filtration of nitrates & phosphates arising within the upper Stour catchment, having regard to Natural England's advice in July 2020 regarding nutrients entering the River Stour;		
	LPRSP4(A) (7) (d)	Addition to 7(d) The development area has a rich and diverse heritage which presents unique opportunities and constraints. It will be important that key parts of the site are carefully designed to ensure appropriate preservation and, where possible, enhancement of heritage assets to the benefit of the garden village community; their awareness, understanding and enjoyment of the special historic environment here.		
	LPRSP4(A) (7) (e)	Addition to 7(e) There are several areas of potential archaeological sensitivity across the site, and these should be surveyed and development should respond to their significance and be informed by a heritage Impact Assessment.		
	LPRSP4(A) (7) (f)	Use of sustainable drainage methods to manage surface water flooding issues and ensure flood risk is not exacerbated elsewhere, including through the preparation of a site-wide Flood Risk Assessment;		

Number	Policy/paragraph	Change propos	ed	
	LPRSP4(A) (7) (h)	Development creates The enhancement of and existing and creation of new a number of ecological		
		corridors through the site, including along or parallel to the River Stour		
	LPRSP4(A) (8)	Governance and Stewardship: will be set out the strategy will identifying:		
	LPRSP4(A) (8) (c)	Maintenance o	f infrastructure, urban <u>public</u> rea	alm, and open spaces will be carried out ;
	LPRSP4(B) Lidsing (1)	1) Phasing & Delivery a) Starting in approximately 2027;		
		<u>Phase</u>	Development	Indicative Complementary Infrastructure
		Preliminaries	N/A	 Access routes into development site Utilities trunking Community engagement established and ongoing
		1 (2027)	• <u>c500 units</u>	 Bus diversion into the site Primary connections into the site, including Establish principle E-W connection through the site AONB-compliant structural planting to south of the site Employment designation allocated Open Space complementary to resi units
		3 (2037)	c1,000 total units New Local Centre Min 1,300 units total	 Ancient woodland enhancement secured Secondary school contribution received Capstone Valley N-S open space/ ped enhancement completed Open Space complementary to resi units Employment site commenced M2J4 upgrade complete

Number	Policy/paragraph	Change proposed		
		 14Ha Employment land Mitigations to surrounding routes implemented M2J4 AONB mitigation complete 3FE Primary complete Open Space complementary to resi units Orbital bus route operational 		
		4 (2042) • c2,000 units • Open Space complementary to resi units		
		 b) A mix of sizes of land parcels should be provided to enable development by a range of types and sizes of developers; c) Ensure that environmental mitigations are delivered in advance of construction, and that requisite infrastructure is ready to operate upon occupation. 		
	LPRSP4(B) Lidsing (3) (d)	The development will create a positive outfacing edge when viewed from the Medway urban area including Lordswood and Hempstead, and the AONB to the south;		
	LPRSP4(B) Lidsing (3) (e)	Floorplates may need to restricted, <u>particularly for employment uses</u> where they impact upon the setting of the AONB, to minimise visual impact.		
	LPRSP4(B) Lidsing (5) (b)	A new 3FE primary school within or adjacent to the local centre, and a contribution towards the creation of a new secondary capacity in the Capstone Valley area;		
	LPRSP4(B) Lidsing (6) (b)	A new orbital bus service: linking Lordswood & Hempstead, and linking to the Medway town centres will be created; i) linking Lordswood & Hempstead, and linking to the Medway town centres ii) serving Boxley and Bredhurst, including exploring the potential for diversion through the site;		
	LPRSP4(B) Lidsing	Replace 6(g) - Placeholder for any required offsite capacity improvements, as necessary and with-6(g) Routes identified as sites for potential mitigations will be subject to further assessment, and this will be undertaken via the Supplementary Planning Document. This will include mitigations in Boxley, Bredhurst and on the A229 and A249 corridors.		
	LPRSP4(B) Lidsing	Addition to 7(c) There are several areas of potential archaeological sensitivity across the site, and these should be surveyed and development should respond to their significance and be informed by a heritage Impact Assessment.		
	LPRSP4(B) Lidsing	Addition to 7(f) The development area has a rich and diverse heritage which presents unique opportunities and constraints. It will be important that key parts of the site are carefully designed to ensure appropriate conservation and enhancement of heritage assets to the benefit of the garden		

Number	Policy/paragraph	Change proposed	
		village community; their awareness, understanding and enjoyment of the special historic environment	
		<u>here.</u>	
	LPRSP5(A)	Amend safeguarded area to reduce impact (See Policies Map below)	
	LPRSP5(A)	POLICY LPRSP5(A) – DEVELOPMENT IN THE LEEDS-LANGLEY CORRIDOR	
		1. Land within the corridor defined on the policies map, will be safeguarded for the delivery of a potential relief road to provide connectivity between the M20 (junction 8) and the A274. Although development in this safeguarded area will be considered, where such development is assessed to be acceptable, the development will contribute to the delivery of the highway infrastructure needs required to deliver the relief road. future development, which will be required to provide a quantum of enabling development which will meet its own and future highway needs and to provide connectivity between M20 junction 8 and the Λ274.	
		2. Development proposals which come forward in the <u>safeguarded area</u> defined corridor will be assessed for their potential to prejudice the delivery of <u>the new relief road</u> a new highway. Proposals for new residential and commercial development coming forward in the <u>safeguarded area defined corridor</u> will need to be accompanied by a <u>plan masterplan</u> demonstrating how the development of the site potentially contributes to or does not inhibit the delivery of <u>a Leeds Langley</u> relief road.	
		 It is not envisaged that general householder developments and/or small scale proposals will be impacted by this policy, but early consultation with the Council is expected and contributions to highways infrastructure cannot be ruled out. 	
	LPRSP5(B) Policy Wording	Invicta Park Barracks is identified as an allocation for <u>a target up to 1,300</u> dwellings from the middle of the Local Plan period. The Council will work with the <u>promoter MoD</u> to produce an agreed Supplementary Planning Document to masterplan and facilitate the site's delivery. The following criteria must be met in addition to other policies of this Local Plan	
	SP5(B)	Trajectory updated.	

Number	Policy/paragraph	agraph Change proposed						
	LPRSP5(B) Invicta Barracks (1)	_	Housing completions are anticipated to commence 2029, with infrastructure being delivered in accordance with the table below;					
		Phase Development		Indicative Infrastructure Secured				
		1 (2027)	• c500 units	 Mechanism agreed for comprehensive redevelopment of the wider Invicta Barracks to deliver 1,300 new homes and appropriate education provision as required; Timescales and phasing for withdrawal confirmed with MoD; Ped/cycle connections to Town Centre Open Space complementary to new homes; Confirmation on reprovision of Hindu Temple; Strategy for re-use of Park House and surrounding parkland/woodland agreed; Biodeversity Plan agreed. 				
		2 (2032)	• c1,000 total units	 Central parkland enhancement completed; A229 Junction improvements completed; Off-site highway mitigations completed New Local/ neighbourhood centre established; Bus diversion into the site; Secondary school requirement established & land allocated; Open Space complementary to new homes. 				

Number	Policy/paragraph	Change proposed
		 Min 1,300 units total Local Centre (Done above with first 100?) New through school All new education provision completed as appropriate; Open Space complementary to new homes;
	227(2) (2)	N-S Bus route operational.
	SP5(B) (3)	Ensuring requisite community facilities, which may include neighbourhood shopping and health facilities in addition to a new through-school, are delivered where proven necessary and in conjunction with housing;
	LPRSP5(B) (7)	Preservation of features of ecological importance, including the retention and enhancement of wildlife corridors, and ensuring that connection with ecological features and corridors outside the site is maintained/enhanced, and securing a minimum 20% biodiversity net gain.
	LPRSP5(B) (9)	Preservation of Park House (Grade II*) and its setting, in particular the parkland to the north and east of Park House to include removal of existing built development at 1-8 (consecutive) The Crescent to enhance/restore the parkland setting; and
	LPRSP5(B)	New Point 11: The SPD should have a focus on celebrating the military heritage of the site.
	LPRSP5(B)	New Point 12: Retention of a Hindu place of worship within the site will be required
	SP5(B)	New Point 13: Provision of an 8 FE all through school (2FE primary and 6FE secondary) on the wider Invicta Barracks site, subject to continuing review of future educational need in Maidstone Borough and an ongoing assessment of other sites in and around the town centre with the scope to accommodate some or all of the educational need.
	LPRSP5(c)	New criteria 11: Development in Lenham and Lenham Heath that would result in a net increase in population served by a wastewater system will need to ensure that it will not have an adverse effect on the integrity of Stodmarsh SAC/SPA/Ramsar site. Where a proposed development falls within the Stour Catchment (e.g. Lenham, east of Faversham Road), or where sewage from a development will be treated at a Waste Water Treatment Works that discharges into the river Stour or its tributaries, then applicants will be required to demonstrate that the requirements set out in the advice letter and accompanying methodology on Nutrient Neutrality issued by Natural England have been met. This will enable the Council to ensure that the requirements of the Habitats Regulations are being met.
	LPRSP5(c)	New criteria 12: the Neighbourhood Plan will preserve and enhance the character and appearance of the conservation area and protect the significances of listed buildings including their setting

Number	Policy/paragraph	Change proposed
	LPRSP5(c)	New criteria 13: Proposals shall be designed to appropriately mitigate any impacts on the setting of the
		Kent Downs
	Para 6.100	The Settlement Hierarchy is established in Policy <u>LPRSS1</u> and is unchanged in regard to the Rural Service Centres as identified in the 2017 Local Plan. The 2021 Settlement Hierarchy Assessment considered the services and facilities available in each settlement and recommends that Coxheath holds comparable characteristics to other Rural Service Centres across the borough. The Rural Service Centre settlements are as follows:
	LPRSP6(A) (1)	 In addition to minor development and redevelopment of appropriate sites in accordance with policy LPRSP7, approximately 55 new dwellings will be delivered on site H1(59), and 100 on LPRSA251, LPRSA202312, and LPRSA364.
	LPRSP6(A) (2) (c)	1c should be amended to 'Improvements to health infrastructure including extension and/or improvements at Orchard Medical Centre and Stockett Lane Surgery at Greensand Health Centre (including branch surgery in Loose).
	LPRSP6(B) 3(d)	Improvements to health infrastructure including extension and/or improvements at Glebe Medical Centre.
	LPRSP6(c)(1)	In addition to minor development and redevelopment of appropriate sites in accordance with policy LPRSP6, approximately 275 new dwellings will be delivered on three allocated sites H1(36) and H1(38), and 100110 on LPRSA310.
	LPRSP6(c) New point (7)	Development will only be permitted if it will not have an adverse effect on the River Beult SSSI and will support the conservation objectives of the River Beult action plan
	LPRSP6(e)	The Policies map showing the settlement boundary will be amended to tightly reflect the site allocation LPRSA295 (See Policies Map section below)
	LPRSP6(e)(4)(a)	Improvements to highway and transport infrastructure including railway station enhancements, a variety of measures to improve sustainable transport infrastructure, and improvements to pedestrian and cycle access in accordance with individual site criteria set out in policies H1(46), LPRSA295 and LPRSA314;
	LPRSP6(e)(4)(b)	Provision of 0.6 form entry expansion at Marden Primary <u>Academy</u> School;

Number	Policy/paragraph	Change proposed
	LPRSP6(e) New Point (6)	
		Development will only be permitted if it will not have an adverse effect on the River Beult SSSI and will
		support the conservation objectives of the River Beult action plan
	LPRSP6(f) (4) (d)	
		Improvements to health infrastructure including extension and/or improvements at Staplehurst Medical
		Health Centre'
	LPRSP6(f) New Point (5)	
		Development will only be permitted if it will not have an adverse effect on the River Beult SSSI and will
		support the conservation objectives of the River Beult action plan
	Para 6.111	The 2021 assessment of population, village services and facilities has identified fivefour villages that
		can be designated as larger villages, these are:
	LPRSP7(a) East Farleigh	East Farleigh has a defined settlement boundary on the Policies Map, and this will be added to the LPR
		document for clarity.
	Para 6.115	Eyhorne Street (Hollingbourne) is a linear settlement which lies to the northeast of Maidstone's urban
		area in the setting of the Kent Downs Area of Outstanding Natural Beauty. The primary school, pre-
		school and one of the local playing fields are approximately 0.5km from the village centre. The village
		does not have a GP surgery or healthcare facilities apart from an osteopath clinic, but does have some
		good key facilities, including a village hall, local shop, post office, and pubs. and a restaurant. Rail
		connections to Maidstone town centre and other retail and employment destinations are good, and
		the village also has a regular bus service to the town centre.
	LPRSP7(C) Sutton Valence Map	The site area on the Policies Map will be amended to reflect the policy and ensure provision of the
		health facility (see Policies Map section below)
	LPRSP7(c) (3) (a)	Improvements to health infrastructure including extension and/or improvements at Sutton Valence
		Surgery and Cobtree Medical Practice, and provision of a new facility at Haven Farm.
	LPRS7(D) Yalding	
	Li No/(b) raiding	The Policies Map and policy will be amended to only show land to the north of Kenwood Road (LPRSA248)
		(see Policies Map section below)
	LPRSP7(d) New Point 4	(See Francis Mary 1997)
		Development will only be permitted if it will not have an adverse effect on the River Beult SSSI and will
		support the conservation objectives of the River Beult action plan
	LPRSP8 (3) New point (f)	
		Where suitable access can be provided.

Number	Policy/paragraph	Change proposed
	LPRSP9 Para 6.132	
		A large part of the northern part of the borough lies within the Kent Downs Area of Outstanding Natural
		Beauty (AONB). This is a visually prominent landscape that contributes significantly to the borough's high
		quality of life. It is an important amenity and recreation resource for both Maidstone residents and
		visitors and forms an attractive backdrop to settlements along the base of the Kent Downs scarp. It also
		contains a wide range of natural habitats and biodiversity. Designation as an AONB confers the highest
		level of landscape protection. The council has a statutory duty to have regard to the purposes of the
		designation, including the great weight afforded in national policy to its conservation and enhancement.
		Within the AONB, the Kent Downs AONB Management Plan 2014-2019 <u>2021-2026</u> provides a framework
		for conserving and enhancing the natural beauty of the area. The council has adopted the Management
		Plan and will support its implementation. Open countryside to the immediate south of the AONB forms a
		large extent of the setting for this designation. In Maidstone this is a sensitive landscape that is coming
		under threat from inappropriate development and is viewed as a resource that requires conservation and
		enhancement where this supports the purposes of the AONB.
	LPRSP9 Para 6.137	
		The High Weald AONB lies beyond the southern boundary of the borough adjacent to the parishes of
		Marden and Staplehurst, within the administrative area of Tunbridge Wells Borough council. Its closest
		point to the borough is at Winchet Hill in the southern part of Marden parish. The council has exactly the
		same statutory duty to conserve and enhance the setting of this AONB as it does with the Kent Downs
		AONB and will apply the same policy considerations for any proposals that may affect its setting. <u>In</u>
		assessing the impact of proposals on the High Weald AONB regard will be had to the High Weald AONB
	LPRSP9 Additional point (8)	Management Plan and its supporting evidence and guidance.
	LPKSP9 Additional point (8)	Opportunities to improve walking and cycling connections will be supported.
Chapter 7 -	- Thematic Strategic Policies	opportunities to improve waiking and eyening connections will be supported.
	LPRSP10(A) Housing Mix	4. Large development schemes Major developments will be expected to demonstrate that
	criterion 4)	consideration has been given to serviced custom and self-build plots as part of housing mix in
	,	line with Policy HOU 9
	Para 7.17	Viability testing has concluded that the identified a low value zone, which encompasses the town
		centre and some of the inner urban area, which is often unable to viably deliver affordable
		housing.
	LPRSP10(B) Affordable Housing	On major housing development sites or mixed-use development sites where 10 or more dwellings

Number	Policy/paragraph	Change proposed
		will be provided, or the site has an area of 0.5 hectares or more, the Council will require the
		delivery of affordable housing.
		1) The target rates for affordable housing provision within the following geographical areas, as
		defined on the policies map, are:
		a) Greenfield development in mid and high value zones at 40%
		b) Brownfield development in high value zone at 40%.
		c) Development in the low value zone and brownfield development in the mid value zone will
		be expected to deliver an element of on-site affordable housing. If it can be demonstrated
		through an open book financial appraisal this is not viable, based on the construction costs
		based on delivering high quality design and public realm, then the developer shall make a
		proportionate off-site contribution to the delivery of affordable housing. Evidence of
		engagement with affordable housing funders and providers, including the council and Homes England as appropriate, should be submitted with the financial appraisal. not
		normally be expected to deliver affordable housing, however where opportunities exist to
		provide affordable housing the council will seek to secure this.
		provide anorable nousing the council will seek to seed this.
		2) Affordable housing provision should be appropriately integrated within the site. In exceptional
		circumstances, and where proven to be necessary, off-site provision will be sought in the
		following order of preference:
		a) An identified off-site scheme;
		b) The purchase of dwellings off-site; or
		c) A financial contribution towards off-site affordable housing.
		3) The indicative targets for tenure are:
		a) 75% Social and affordable rented.
		b) A minimum of 25% First Homes
		4) On new build housing developments, the affordable housing element will be expected to meet the
		optional technical standard M4(2). Where 25% of First Homes will not be adequate to meet the
		minimum 10% Affordable Home Ownership target set by the NPPF then any shortfall can be met
		through the provision of First Homes or an alternative Affordable Home Ownership product.
		through the provision of this fromes of an alternative Anortable frome ownership product.

Number	Policy/paragraph	Change proposed
		5) Developers are required to enter into negotiations with the council's Housing Department, in
		consultation with registered providers, at the earliest stage of the application process to
		determine an appropriate tenure split, taking account of the evidence available at that time.
		a) The council will seek provision of 20% affordable housing for schemes that provide for C3 retirement housing on greenfield and brownfield sites in greenfield mid to high value zones
		and brownfield development in high value zones. the rural and outer urban areas. C2 uses will not be expected to deliver affordable housing.
		b) The council has set a zero affordable housing rate for fully serviced residential care homes and nursing homes.
		c) Where it can be demonstrated that the affordable housing targets cannot be achieved due to economic viability, the tenure and mix of affordable housing should be examined prior to
		any variation in the proportion of affordable housing.
		The <u>adopted Affordable</u> and Local Needs Housing Supplementary Planning Document contains further detail on how the policy will be implemented.
		Development in the low value zone and brownfield development in the mid value zone will be expected
		to deliver an element of on-site affordable housing. If it can be demonstrated through an open book
		financial appraisal this is not viable, based on the construction costs based on delivering high quality
		design and public realm, then the developer shall make a proportionate off-site contribution to the
		delivery of affordable housing.
		Evidence of engagement with affordable housing providers, including the council, should be submitted
		with the financial appraisal.
	Para 7.31	Amend LPR text para 7.31 as follows:
		The council's adopted Economic Development Strategy (2015 -2021) sets out an economic vision for the
		borough in 2031 <u>2030</u> . through its 'ambition statement'. The strategy goes on to identify five priorities
		to capitalise on the borough's economic assets and to create the right conditions for growth.
		underpinning this vision, as follows: These are 1) retaining and attracting investment; 2) stimulating
		entrepreneurship; 3) enhancing Maidstone town centre; 4) meeting skills needs and 5) improving the

\mathbf{r}
-
٠.
_

Number	Policy/paragraph	Change proposed				
		infrastructure. This strategy is currently under review and is expected to be adopted prior to this Local				
		Plan Review. 1) Open for business; 2) A greener, more productive economy; 3) A thriving rural economy;				
		clusive growth; and 5) Destination Maidstone Town Centre.				
	Para 7.37	Amend LPR text para 7.37 as follows:				
		The former Syngenta Works site in Yalding is an allocation largely carried over from the Local Plan 2017,				
		although it is now proposed for a mix of employment uses only.				

Paragraphs 7.61 - 7.69 Woodcut Farm LPREMP1(4)

7.60 There is The site at Woodcut Farm offers a unique opportunity in the borough to provide a prestigious business park at Junction 8 of the M20 that is well connected to the motorway network and that can provide for a range of job needs up to 2037. The Woodcut Farm site will meet the 'qualitative' need for a new, well serviced and well-connected mixed-use business park in the borough which can meet the anticipated demand for new offices, small business orientated space, stand-alone industrial and manufacturing space built for specific end users and smaller scale distribution businesses. This site will overcome this 'qualitative' gap in the borough's existing portfolio of employment sites and will thereby help to diversify the range of sites available to new and expanding businesses. The key priority for the Woodcut Farm site is the delivery of new office/research & development and warehousing floorspace.

7.61 Outline permission was granted in 2018 for a mixed-use commercial development comprising B1(a), B1(b), B1(c) and B8 units, with a maximum floorspace of 45,295m². The split is approximately 50/50 B1 and B8 uses and will contribute significantly towards the evidenced need for 74,330m2 of this type of floorspace by the end of the plan period. Whilst the site is yet to deliver floorspace, works are occurring on site relating to pre-commencement conditions attached to the outline permission and should deliver over the next couple of years. As such, this site will be kept under review as the Local Plan Review progresses. At this stage, it remains important to continue to set out allocation specific detail regarding the development of the Woodcut Farm site, should the current permission fail to deliver or a new application were to come in.

7.62 The site will provide at least 10,000m2 of office floorspace, thereby contributing significantly towards the evidenced need for 24,600m2 of this type of floorspace by the end of the plan period. High quality office development is sought providing complementary provision to the town centre. As the viability of office development may be challenging in the shorter term, land will be safeguarded specifically for E(g) uses, and for no other purpose, pending the viability position improving in the later part of the plan period. This approach will help ensure that the site delivers a genuine mixed B class use business park, which is what is required, rather than a logistics park or conventional industrial estate. Industrial (B2) and distribution (B8) uses are nonetheless appropriate as part of the mix of uses on the

site and, in addition to the office requirement, the allocation will help deliver the additional floorspace which is required in the borough by 2037.

7.63 At this stage, it remains important to continue to set out allocation specific detail regarding the development of the Woodcut Farm site, should the current permission fail to deliver or a new application were to come in. The 2017 Local Plan detailed allocation policy EMP1(4) is therefore rolled forwards into this Local Plan Review and should be referred to during the application process.

7.61 The site, which is some 25.8ha in total, is situated to the west of the A20/M20 junction (junction 8). It comprises the wedge of land lying between the M20 to the north east and the A20 to the south west. The site is agricultural land, divided into fields by hedgerows which predominately run in a north-south direction. The site is also bisected north south by a watercourse which eventually runs into the River LentothesouthoftheA20. The land is undulating, the ground rising up from either side of the watercourse. To the south the site borders a number of dispersed properties which front onto the A20 (Ashford Road). To the south east the site is bounded by Musket Lane. To the north west lies Crismill Lane and a substantial tree belt which fronts onto this lane. The site boundary then follows the hedge belt which adjoins Crismill Lane approximately halfway down its length and links to the complex of buildings at Woodcut Farm and turns south to the A20, running along the eastern boundary of the fields which front onto the Woodcut Farm access.

7.62 The site is located in the countryside and lies within the setting of the nationally designated Kent Downs Area of Outstanding Natural Beauty (AONB). The site falls within the White Heath Farmlands landscape character sub-area where landscape condition is poor overall, partially because of the fragmentation caused by the existing highway infrastructure. Landscape sensitivity for the character sub-area is recorded as moderate, the landscape providing the setting of the Kent Downs (AONB).

7.63 The site itself was specifically assessed in the Maidstone Landscape Capacity Study (2015). This found that the site has a high degree of sensitivity in landscape terms and an accordingly low capacity to accommodate new employment-related development. This being the case, any future development proposals must be planned with very careful attention to the site's visual and physical relationship with the AONB, responding to the site's topography and natural landscape features in terms of the scale, design, siting, use, orientation, levels and lighting of buildings and associated development, alongside infrastructure and landscaping requirements.

7.64 To achieve a high-quality scheme in this prime location, a campus style development will be delivered in a parkland setting. This will be created through the retention and enhancement of existing tree and hedge belts, including those subject to Tree Preservation Orders no. 19 of 2007 and no. 17 of 2007, and substantial additional structural landscaping within the site in the form of shaws and woodland blocks. This should include the retention and reinforcement of the streamside vegetation. Landscape buffers will also be established along the principal site boundaries, including to help provide a setting to the Grade II listed Woodcut Farmhouse and to help secure the residential amenity of nearby residential properties.

7.65 Buildings will cover no more than 40% of the site. This figure excludes the westernmost field, of some 9ha in area, which is reserved as an undeveloped area to include an enhanced landscape buffer to establish a clear and strong boundary between the development and the wider countryside to the east of Bearsted. This area should be managed and structured as open woodland with associated biodiversity benefits and the potential to establish woodland pasture in the future.

7.66 The flatter area of the site, to the east of the stream, is better able to accommodate larger footprint buildings up to 5,000m2 with heights restricted to a maximum of 12m. To the west of the stream the land rises and is suited to smaller footprint buildings of up to 2,500m2 and up to 8m in height. The siting, scale and detailed design of development within this area must also have particular regard to the setting of Woodcut Farmhouse (Grade II listed). On the highest part of the site, as shown on the policies map, building footprints will be limited to 500m2.

7.67 There are archaeological remains in the immediate vicinity of the site, including an Anglo-Saxon burial site. Measures appropriate to the actual archaeological value of the site, revealed by further survey as needed, will be addressed. There are no statutory or non-statutory sites of nature conservation importance within the site and the County Ecologist advises that the potential for impacts on designated sites is limited. As is normal practice for a proposal of this nature, an ecological scoping study will be required to establish the presence of, and potential for, any impacts on protected species

7.68 Vehicular access to the site will be taken from the A20 Ashford Road and a Transport Assessment will identify the scope of improvements required to the junctions (and associated approaches) at:

Number	Policy/paragraph	Change proposed
		the M20 Junction 8 (including the west-bound on-slip and merge); the A20 Ashford Rd/M20 link road roundabout;
		• the A20 Ashford Rd/Penford Hill junction;
		• the A20 Ashford Rd/Eyhorne Street/Great Danes Hotel access; and the Willington Street/A20
		* Ashford Rd junction.
		7.69 The site is located on a bus route (A20) but without significant additional dedicated measures it is highly likely that workers and visitors travelling to and from the site will be highly reliant on their private cars. A Travel Plan will be required to demonstrate how development will deliver significantly improved access by sustainable modes, in particular by public transport but this could also include cycling, walking and car share initiatives.
	Paragraphs 7.70 – 7.73	Former Syngenta Works, Hampstead Lane, Yalding <u>LPRSAEMP1</u> RMX1(4)
		7.70 The former Syngenta Works site near Yalding is a large, flat, previously developed or 'brownfield' site (19.5ha) about one kilometerres to the west of Yalding village and adjacent to Yalding Railway Station. Immediately to the east of the site is a canalised section of the River Medway. The site was previously used for agro-chemicals production and was decommissioned in 2002/2003. The site has been cleared of buildings, apart from an office building at the site entrance, and the land has been remediated to address the contamination resulting from its previous use. Permission was granted in March 2020 for external works to the office building in the northwest corner and a new car park.
		7.71 The whole site lies within Flood Zone 3a and any proposal must therefore fulfil the NPPF's Sequential and Exception Tests. The aim of the Sequential Test method set out in the NPPF is to steer new development to areas with the lowest probability of flooding. If, following application of the
		Sequential Test, it is not possible for the development to be located in areas with a lower probability of
		flooding, the Exception Test can be applied. Crucial to any redevelopment of this brownfield site is the identification of a comprehensive scheme of flood mitigation which addresses the identified flood risk.
		7.7 <u>12</u> An outline planning application for the redevelopment of the site to provide a new business park of up to 46,447 sqm of B1(c), B2 and B8 accommodation with associated access, parking and infrastructure works, was submitted to approved by the Council in 2019 2021. This is broken down as:

Number	Policy/paragraph	Change proposed
		up to 21,655sqm light industrial uses (B1(c), now E(g)(iii) use class); and up to 24,792sqm of warehouse
		use (B8 use class). The proposal is for the site to be able to run 24 hours per day, 7 days per week. It
		includes an area outside of the allocation boundary, upon land designated as an 'ecological mitigation
		area'. However, through the application process, it is considered that development in this area would
		not result in any significant landscape or visual impacts above the allocated part of the site, and there
		would still be the amount of land required under the site policy (13ha) to the south that would be used
		for ecological mitigation and enhancement.
		7.72 The whole site lies within Flood Zone 3a and any proposal must therefore fulfil the NPPF's
		Sequential and Exception Tests. The aim of the Sequential Test method set out in the NPPF is to steer
		new development to areas with the lowest probability of flooding. If, following application of the
		Sequential Test, it is not possible for the development to be located in areas with a lower probability of
		flooding, the Exception Test can be applied. Crucial to any redevelopment of this brownfield site is the
		identification of a comprehensive scheme of flood mitigation which addresses the identified flood risk.
		Subject to such a scheme being achievable, the site is potentially suitable for employment uses.
		7.73 The outline development proposal, as submitted in 2019, is yet to be determined pending the
		outcome of the Sequential and Exception Tests. However, in March 2021 Members of the Planning
		Committee voted to grant outline consent for the proposal, subject to completion of the
		Sequential/Exception Tests and necessary legal agreements – concluding that the development is
		acceptable and overwhelmingly compliant with the policy requirements. This major employment site in
		the borough is therefore recognised as a significant contributor to meeting employment floorspace
		needs over the plan period and can be expected to deliver in the short to medium term, given the
		advanced stage of obtaining planning consent secured. At this stage, it remains important to continue
		to set out allocation specific detail regarding the development of the Former Syngenta Works site,
		should the current permission fail to deliver or a new application were to come in. The 2017 Local Plan
		detailed allocation policy RMX1(4) is therefore rolled forwards into this Local Plan Review and should be
		referred to during the application process.

Number	Policy/paragraph	Change prop	osed						
	Policy LPRSP11(B)	Allocated sit	es – employment						
		1. The sites allocated under policies LPREMP1(1), LPREMP1(2), LPREMP1(4), LPRSAEmp1RMX1(4), and LPRSA260 will deliver approximately 105,000m2 employment floorspace to help meet employment needs during the plan period. Development will be permitted provided the criteria for each site set out in the detailed site allocation policies are met.							
		Allocated sit	es – mixed use						
		2. The sites a	allocated under po	olicies LPR RMX1(1), Ll	PRRMX1(3	3), LPRSA078	, LPRSA144,		
		LPRSA145, L	PRSA146, LPRSA14	17, LPRSA148, LPRSA	149, and L	PRSA151, w	ill deliver a ı	mix	
		• •	•	nployment floorspace meet the borough's	•	· 		orspace,	
		Developmen	t will be permitte	d provided the criteri	a for each	site set out	in the detai	led site	
		Allocation po	olicies are met.						_
	LPRSP11(B) Creating New					Indicative C	apacity (sqm)	
	Employment Opportunities Table on page 128.	Site Ref	Site Name	Growth Location	E(g) office m ²	B2 industrial m ²	B8 distribution m ²	Town centre uses m ²	
		LPRRMX1(3)	King Street Car Park	Maidstone Town Centre	-	-	-	<u>1,400</u> -700	
		LPRSA145	Len House	Maidstone Town Centre	-	-	-	3,612	
		LPRSA147	Gala Bingo & Granada House	Maidstone Town Centre	-	-	-	TBD	
		LPRSA148	Maidstone Riverside	Maidstone Town Centre	-	-	-	TBD	
		LPRSA149	Maidstone West	Maidstone Town Centre	-	-	-	TBD	
		LPRSA151	Mote Road	Maidstone Town Centre	1,169	-	-	-	
		LPRSA144	High St/ Medway	Maidstone Town		-	-	150	

Number	Policy/paragraph	Change prop	oosed				
			St	Centre			
		LPRSA146	Maidstone East	Maidstone Town Centre	5,000 -	2,000	
		LPRRMX1(1)	Newnham Park (Kent Medical	Maidstone Urban Area	21,270	14,300	
			Campus)				
		LPREMP1(4)	Woodcut Farm	Maidstone Urban Area	49,000	-	
		EMP1(1)	West of Barradale Farm	Headcorn	3,500	-	
		EMP1(2)	South of Claygate	Marden	4,000	-	
		LPRSA260	Ashford Road	Lenham	2,500	-	
		LPRSA078	Haven Farm	Sutton Valence		<u>400</u> 788	
		LPRSAEmp1	Former Syngenta Works	Yalding	46,000	-	
	Paragraph 7.75.	of the origin for retireme partially bee	al allocation from t nt living. <u>As the de</u> n implemented, it	the 2017 Local Plan h tailed site allocation is to be retained as p	as been developed a (policy RMX1(3)) from art of this Local Plan	as such for the short tern as the King's Lodge, apart m the 2017 Local Plan ha I Review (see Table 8.1).	ments <u>s only</u> As such,
			•		•	or retail and residential u	-
				· ·	•	to reflect the development tion with the wider	ent that
		·	•	rea could be brought	•	n. This would enable a	
		· ·			-	t this gateway location to	the
		town centre	• •		accounting officer a	t and bate way recation to	
	Policy LPRSP12	New criteria	: In determining p	lanning applications,	regard shall be had t	to the Kent Rights of Way	<u></u>
	·			ed to protect and enl	-	-	

Number	Policy/paragraph	Change proposed
	Paragraph 7.82	The policies for individual site allocations set out the requirements for contributions towards strategic and local highway infrastructure at key locations and junctions, and key improvements include:
		 Capacity improvements and signalisation of Bearsted roundabout and capacity improvements at New Cut roundabout. Provision of a new signal pedestrian crossing and the provision of a combined foot/cycle way between these two roundabouts. Improvements to M20 J7 roundabout, including widening of the coast bound off-slip and creation of a new signal-controlled pedestrian route through the junction. Capacity improvements at M2 J5 (located in Swale Borough). Upgrading of Bearsted Road to a dual carriageway between Bearsted roundabout and New Cut roundabout. Interim improvement to M20 junction 5 roundabouts including a white lining scheme. Traffic signalisation of M20 junction 5 roundabout and localised widening of slip roads and circulatory carriageway. Capacity improvements at the junction of Fountain Lane and the A26 Tonbridge Road. Bus prioritisation measures including seeking to make use of smart technology on the A274 Sutton Road from the Willington Street junction to the Wheatsheaf junction, together with bus infrastructure improvements, including bus transponders, for example. Improvements to capacity at the junctions of Willington Street/Wallis Avenue and Sutton Road. Highway improvements at Boughton Lane and at the junction of Boughton Lane and the A229 Loose Road. Linton Crossroads junction improvements. Capacity improvements at the junction of A229, Headcorn Road, Station Road and Marden Road at Staplehurst. Capacity improvements at Hampstead Lane/B2015 Maidstone Road junction at Yalding. A20 Coldharbour roundabout, A229/A274 Wheatsheaf junction and A20 Ashford Road/Willington Street junction improvements

Number	Policy/paragraph	Change proposed
	Paragraph 7.85	Consideration of the potential construction of a LLRR is a requirement of Policy LPR1 of the review of the Local Plan Review. The case for the justification of the construction and the delivery of a LLRR lies with the County Council as the highway authority. The Local Highways Authority (Kent County Council) has confirmed that whilst it will not currently be seeking to promote a route in this corridor, should Maidstone Borough Council require such a route to support future development the Local Highway Authority will work to assist this.
	Paragraph 7.87	The ITS will seek to address parking issues by producing a refreshed Town Centre Parking Strategy. A key aspect of this strategy will be the use of measures to provide disincentives to the use of long-term car parking in the town centre whilst prioritising shoppers and visitors; by utilising long-stay town centre parking tariffs to encourage a shift to sustainable modes of transport such as Park and Ride and reviewing the Residents' Parking Zones to ensure they are fair, simple and meet the needs of all road users.
	Paragraph 7.88-89	Park and Ride The council has been operating Park and Ride services in Maidstone since the early 1980s and was one of the first local authorities in the UK to introduce the concept. The service aims to address the growing peak time congestion in the town centre and has met with varying levels of success to date. Two sites are currently in operation at London Road and Willington Street, following the closure of the Sittingbourne Road site in February 2016, which in total comprise some 918 parking spaces. The council will continue to review and improve the functionality and effectiveness of Park and Ride services in Maidstone, including through the investigation of whether additional sites may be available and deliverable to contribute towards wider objectives for sustainable transport and air quality.
	Policy LPRSP12 (3) (b)	Deliver modal shift through managing demand on the transport network through enhanced public transport and the continued Park and Ride services and walking and cycling improvements;
	Policy LPRSP12 (4)	Within the bus and hackney carriage corridors, as defined on the policies map, the council and the highway authority will develop preference measures to improve journey times and reliability and make public transport more attractive, particularly on park and ride routes, the radial routes into the town centre and in connecting the Garden Settlements. Such measures will include:
	Paragraph 7.130	Other infrastructure will also be provided on site via S.106 where it is of a strategic scale to do so and so this would be the best approach to secure infrastructure, for example the Garden Communities.

Number	Policy/paragraph	Change proposed
		However, the Council will ensure that there is no duplication of infrastructure spending and so the
		required infrastructure for these locations will be set out clearly in the site allocation policy through the
		ITS and IDP.
	Policy LPRSP13	1. Where development creates a requirement for new or improved infrastructure beyond existing provision, developers will be expected to provide or contribute towards the additional requirement being provided to an agreed delivery programme. In certain circumstances where proven necessary, the council may require that infrastructure is delivered ahead of the development being occupied.
		2. Detailed specifications of the site specific contributions required are included in the site allocation policies (these are not exhaustive lists). Development proposals should seek to make provision for all the land required to accommodate any additional infrastructure arising from that development. Dedicated Planning Agreements (S106 of the Town and Country Planning Act,1990) will be used to provide a range of site specific mitigation, in accordance with the S106 tests, which will normally be provided on-site but may where appropriate be provided in an off-site location or via an in-lieu financial contribution. In some cases, separate agreements with utility providers may be required. Where necessary S.278 agreements will be used to secure mitigation in connection with the Strategic Road Network.
		3. Where developers consider that providing or contributing towards the infrastructure requirement would have serious implications for the viability of a development, the council will require an "open book" approach and, where necessary, will operate the policy flexibly.
		4. Where there are competing demands for contributions towards the delivery of infrastructure, secured through section 106 legal agreements, the council will prioritise these demands in the manner listed below:
		Infrastructure priorities for residential development: i i. Affordable housing ii ii. Transport iii iii. Open space iv iv. Education v v. Health vi vi. Community facilities vii vii. Public realm viii viii. Waste Management

Policy/paragraph	Change proposed
	ix ix. Public services, &,
	x x. Libraries
	Infrastructure priorities for business and retail development:
	initiasti detaile priorities for susmess and retail development
	i) Transport
	ii) Public realm
	iii) Open space, &,
	iv) Education/skills
	This list serves as a guide to the council's prioritisation process, although it is recognised that each site and development proposal will bring with it its own issues that could mean an alternate prioritisation is used that includes priorities not listed above from other infrastructure providers.
	5. The Community Infrastructure Levy will continue to be used to secure contributions to help fund the strategic infrastructure needed to support the sustainable growth proposed in Maidstone Borough set out in the Infrastructure Delivery Plan & Infrastructure Funding Statement. The CIL rate will be reviewed to reflect latest changes in development costs and land/floorspace values across the borough in line with viability evidence and the proposals contained within this plan.
	6. Infrastructure schemes that are brought forward by service providers will be encouraged and supported, where they are in accordance with other policies in the Local Plan. New residential and commercial development will be supported if sufficient infrastructure capacity is either available or can be provided in time to serve it.
	7. Open space development will be expected to be delivered meeting the following criteria:
	 Development which contributes to the creation of, or enhancement of the existing fabric of open spaces within the borough will be supported.
	ii. All new development should make a contribution, either on site, or where not feasible, offsite to improving the borough's open spaces.
	iii. On some strategic sites, open space will be allocated as a part of the land uses required within the site allocation.
	iv. Existing local open spaces fitting the definition in NPPF Para 102 will be protected.
	Policy/paragraph

Number	Policy/paragraph	Change proposed
		v. Unless stated in a site allocation new developments should make a contribution
		towards increasing and improving open space as set out in INF1.
		8. The Council will investigate the need for an infrastructure guidance document in order to support the
		delivery of infrastructure in the Borough.
	Para 7.153	7.153 The Stodmarsh SAC/SPA/Ramsar site is sensitive to increases in nitrogen and
		phosphorous arising from the River Stour. Natural England has agreed a mitigation strategy
		that requires developments that would result in a net increase in population served by a
		wastewater system within the Stour catchment area to demonstrate that they will not result in
		a net increase in nitrogen and phosphorous at the Stodmarsh SAC/SPA/Ramsar site.
		Developments in and around Lenham, including Heathlands Garden Settlement and the
		Lenham Broad Location for growth, will be required to meet the requirements of the
		mitigation/offsetting strategy, as set out in Natural England's advice note on Nutrient
		Neutrality issued in November 2020, or any updates to that advice.
	Policy LPRSP14A (1)	1. To enable Maidstone Borough to retain a high quality of living, protect and enhance the
		environment, and to be able to respond to the effects of climate change, developers will ensure
		that new development incorporates measures where appropriate to:
		a. Deliver a minimum 20% on site Biodiversity Net Gain on new residential development, having
		regard to Biodiversity Opportunity Areas and/or Nature Recovery Networks. Biodiversity Net
		Gain should be calculated in accordance with the latest Natural England/ <u>DEFRA</u> biodiversity metric or equivalent
		b. Protect positive landscape character, areas of Ancient Woodland, veteran trees, trees with
		significant amenity value, important hedgerows, features of biological or geological interest,
		ecosystem services and the existing public rights of way network from inappropriate
		development, and avoid significant adverse impacts as a result of development through the
		provision of adequate buffers and in accordance with national guidance.
		End of Section 1 add - Regard shall be had to the forthcoming design and sustainability DPD which will
		further detail application of this policy.

Number	Policy/paragraph	Change proposed
	Policy LPRSP14A (2)	Control pollution to protect ground and surface waters where necessary and mitigate against
		the deterioration of water bodies and adverse impacts on Groundwater Source Protection
		Zones and principal aquifers, and incorporate measures to improve the ecological status of
		water bodies as appropriate; Major developments will not be permitted unless they can
		demonstrate that new or existing water supply, sewage and wastewater treatment facilities
		can accommodate the new development. Wastewater treatment and supply infrastructure
		must be fit for purpose and meet all requirements of both the permitting regulations and the
		Habitats Regulations (for example in relation to nutrient neutrality at the Stodmarsh
		SAC/SPA/Ramsar site)
	Policy LPRSP14A (3)	Enhance, extend and connect habitats to enhance the borough's network of sites that incorporates
		designated sites of importance for biodiversity, priority habitats, Local Wildlife Sites and fragmented
		Ancient Woodland; support opportunities for the creation of new Biodiversity Action Plan priority
		habitats; create, enhance, restore and connect other habitats, including links to habitats outside
		Maidstone Borough, where opportunities arise;
	Policy LPRSP14A	New criteria 9:
		The council will work in partnership with landowners, land managers and developers to encourage
		better soil handling practices to avoid the degradation of soil and ensure soil functions are maintained
		as appropriate.
	Policy LPRSP14A	New Criteria 10:
		New development involving the creation of surface water runoff will be required to provide SuDS.
		Where possible, such SuDS will need to integrate with on-site blue-green infrastructure in order to
		increase biodiversity.
	Para 7.170	This rich historical resource is, however, vulnerable to damage and loss including of local skills. This
		importance is signified by the fact that heritage assets are inherently irreplaceable; once lost they are
		gone forever. Through the delivery of its local plan, and its wider activities, the council will act to record,
		conserve and enhance the borough's heritage assets. This will be underpinned by actions taken in
		response to a heritage assessment review which will feed into later iterations of this Plan. This is
		underpinned by actions in response to the Maidstone Heritage Asset Assessment.
	Policy LPRSP14(B) (2)	Through the development management process, securing the sensitive management and design of
		development which impacts on heritage assets and their settings and positively incorporates heritage

Policy/paragraph	Change proposed
	assets into wider development proposals. This includes the potential public benefits from development
	impacting a heritage asset.
Policy LPRSP14(C) (5)	Require the integration of blue-green infrastructure into qualifying major new development in order to
	mitigate urban heat islands, enhance urban biodiversity, and to contribute to reduced surface water run
	off through the provision of SuDS.
Policy LPRSP14(C) (7)	Require high levels of water efficiency in new residential development to ensure that water
	consumption should not exceed 110l per person per day. New dwellings should be built to ensure that
	wholesome water consumption is not greater than 110 litres/person/day.
Policy LPRSP14(C)	New Clause 10: Development must have regard to surface water management plans.
ı	Policy LPRSP14(C) (5) Policy LPRSP14(C) (7)

Chapter 8 Detailed Site Allocation Policies

I	Table 8.1		Allocations expected	- I I I I I I I I I I I I I I I I I I I				ocations Superseded		
		Allocations complete	to complete 2020-22	Allocations	s not comp	lete	Superseded Policy	Superseded By		
		H1 (1)	H1 (5)	H1 (2)	H1 (22)	H1 (54)	H1 (13)	LPRSA 144		
		H1 (6)	H1 (16)	H1 (3)	H1 (24)	H1 (59)	RMX1 (2)	LPRSA 146		
		H1 (20)	H1 (23)	H1 (4)	H1 (25)	H1 (65)	RMX1 (4)	LPRSAEmp1		
		H1 (32)	H1 (29)	H1 (7)	H1 (26)	EMP1 (1)	RMX1 (5)	LPRSA 148		
		H1 (34)	H1 (31)	H1 (8)	H1 (27)	EMP1 (2)	RMX1 (6)	LPRSA 151		
		H1 (35)	H1 (33)	H1 (9)	H1 (28)	EMP1 (4)				
		H1 (37)	H1 (39)	H1 (10)	H1 (30)	RMX1 (1)				
		H1 (40)	H1 (43)	H1 (11)	H1 (36)	RMX1 (3)				
		H1 (42)	H1 (45)	H1 (12)	H1 (38)	RMX1 (4)				
		H1 (44)	H1 (47)	H1 (14)	H1 (41)					
		H1 (51)	H1 (53)	H1 (15)	H1 (46)					
		H1 (51)	H1 (53)	H1 (15)	H1 (46)					

Number	Policy/paragraph	Change proposed	j						
		H1 (55)	H1 (56)	H1 (17)	H1 (48)				
		H1 (57)	H1 (58)	H1 (18)	H1 (49)				
		H1 (61)	H1 (60)	H1 (19)	H1 (50)				
		H1 (62)	H1 (63)	H1 (21)	H1 (52)				
		H1 (64)	H1 (66)		licies are not of ot anticipated	•	ese policies erseded by		
		EMP1(3) These policies are complete and will not be retained when the Local Plan Review is Adopted.	are anticipated to be	complete They are	d before Octo expected to b	ober 2022. As so be retained in be i	such they a	re not exp	ected to
	Table 8.2							Town	
		Site Ref	Site Name		Growth Loca	ation	use m²	centre use m²	Resi units
		LPRSA145	Ler	House	Maidston	e Town Centre		3,600	159
		LPRSA147	Gala Bingo & Granada	House	Maidston	e Town Centre		500	40
İ		LPRSA148	Maidstone Ri	verside	Maidston	e Town Centre	5,148	2,574	650
		LPRSA149	Maidston	e West	Maidston	e Town Centre	1,034	517	130
		LPRSA151	Mot	e Road	Maidston	e Town Centre	1,250	0	172
		LPRSA144	High St/ Med	lway St	Maidston	e Town Centre		150	50

Number	Policy/paragraph	Change propo	sed				
		LPRSA146	Maidstone East	Maidstone Town Centre	5,000	2,000	500
		LPRSA366	Springfield Tower	Maidstone Urban Area	-	-	150
		LPRSA152	Former Royal British Legion Site	Maidstone Urban Area	-	-	8
		LPRSA265	Land at Abbey Gate Farm	SW of Maidstone	-	-	250
		LPRSA270	Land south of Police HQ	S of Maidstone	-	-	196
		LPRSA172	Land at Sutton Road	SE of Maidstone	-	-	75
		LPRSA362	Police HQ, Sutton Rd	SE of Maidstone	-	-	135
		LPRSA266	North of Ware St	NE of Maidstone	-	-	67
		LPRSA303	EIS Oxford Rd	E of Maidstone	-	-	20
		LPRSA101	Land south of A20	Harrietsham	-	-	53
		LPRSA071	Land at Keilen Manor	Harrietsham			47
		LPRSA310	Land at Moat Rd	Headcorn	-	-	110
		LPRSA260	Ashford Road	Lenham	2,500	-	-
		LPRSA295	Land north of Copper Ln & Albion Rd	Marden	-	-	113
		LPRSA066	Land east of Lodge Rd	Staplehurst	-	-	78
		LPRSA114	Land at Home Farm	Staplehurst	-	-	49
		LPRSA360	Campfield Farm	Boughton Monchelsea	-	-	30
		LPRSA312	Land <u>at Forstal Lane</u> north of Heath Rd	Coxheath			85
		LPRSA364	Kent Ambulance HQ	Coxheath			10
		LPRSA251	Land at Former Orchard Centre Heath Rd	Coxheath			5
		LPRSA204	Land south east of Eyhorne Street	Eyhorne St (H'bourne)	-	-	9
		LPRSA078	Haven Farm & L/a 4 Southways	Sutton Valence	400	1,500	100
		LPRSA248	North of Kenward Rd	Yalding	_	-	100

Policy/paragraph	Change proposed
LPRSA078 Principals bullet 4, sub	110 dwellings across the two sites (including 5 self/custom build plots and 40% affordable housing)
bullet 1	
Table 8.2, line LPRSA078 – Haven	Swap the figures 400 and 1,500 over. 400sqm relates to 'village hub' shops, and 1,500sqm relates to
Farm	proposed GP surgery.
Table 8.2, line LPRSA147 – Gala	Remove reference to 500m2 retail use. Replace with 'TBD'
Bingo & Granada House	
Table 8.2, line LPRSA148 –	Remove reference to 5,148m2 of retail use and 2,574m2 employment. Replace with 'TBD'
Maidstone Riverside	
LPRSA146 – Maidstone East	The development shall incorporate commuter car parking to serve Maidstone East station
	If a car free or reduced level of parking is proposed, proportionate and directly related contributions
	will be required
	"It is envisaged that highway access to the residential development shall be taken from Sandling Road.
	An additional, in-bound only access to the former Sorting Office part of the site could be taken from
	Fairmeadow, subject to any impact upon the wider public realm strategy."
LPRSA148 – Maidstone Riverside	Maidstone Riverside is included as a draft <u>an</u> allocation for the development of approximately 650
	dwellings, 5,148m2 of retail use and 2,574m2 employment. and a suitable mix of employment, retail
	and town centre uses. The following conditions are considered appropriate to be met before
	development is permitted
LPRSP149 – Maidstone West	Maidstone West is included as a draft allocation for the development of approximately 210 130
	dwellings, and no net loss of town centre uses
LPRSA151 – Mote Road	Access/Highways and transportation
	• Secure cycle parking for residents to be provided.
	• The development should provide improved pedestrian crossing facilities.
LPRSA295 Landscape/ Ecology	Additional criteria: Provide an Ecological Impact Assessment of development sites and any additional
	land put forward for mitigation purposes to take full account of the biodiversity present
LPRSA 204 Design Bullet 2	Design of the site will need to ensure neighbouring resident's amenity is protected.
LPRSA310 Policy Title	Policy LPRSA310 – Mote <u>Moat</u> Road, Headcorn
	LPRSA078 Principals bullet 4, sub bullet 1 Table 8.2, line LPRSA078 – Haven Farm Table 8.2, line LPRSA147 – Gala Bingo & Granada House Table 8.2, line LPRSA148 – Maidstone Riverside LPRSA146 – Maidstone East LPRSP149 – Maidstone West LPRSA151 – Mote Road LPRSA295 Landscape/ Ecology LPRSA 204 Design Bullet 2

Number	Policy/paragraph	Change proposed
	LPRSA362 Policy Text	Maidstone Police HQ is included as a draft allocation for the development of approximately 247
		dwellings and approximately 1,500sqm 7,500sqm of commercial and community uses. The
		following conditions are considered appropriate to be met before development is permitted.
	LPRSA265 Access 3 rd bullet	No vehicular access, other than emergency access shall be proposed from Stockett Lane/Straw Mill <u>Hill</u> <u>Lane</u>
	LPRSA362 Access New Point	Prior to the first occupation, the private access gate between the site and Boughton Ln shall be closed to traffic, but for emergency / operational police vehicles.
	LPRSA366 Transport new bullet	The site should be designed to complement and enable local improvements to the A229.
	LPRSA172 Design 6 th bullet	Development shall demonstrate that the layout, scale and form of development has regard to the need to preserve and enhance the setting of the grade II listed Rumwood Court, including through a LVIA.
	LPRSA066 Transport Bullet 2	The developer shall liaise with KCC Highways regarding and measures necessary to manage through traffic/rat running, including consideration the cumulative effect of developments on the A229 corridor and mitigations will be required to address this.
	LPRSA066 Transport New 3 rd Bullet	The developer shall liaise with KCC Highways regarding and measures necessary to manage through traffic/rat running, including consideration the cumulative effect of developments on the A229 corridor and mitigations will be required to address this.
	LPRSA312	Remove the Policy
	LPRSA202	Re-introduce this policy from Reg18b, for 85 units, in line with the capacity identified in the SLAA. LPRSA 202 – Land at Forstal Lane / Stockett Lane Coxheath Land at Forstal Lane is included as an allocation for the development of approximately 85 dwellings at a density appropriate to its village fringe setting. The development and site capacity shall be informed by the following.
		 Design and Layout The site lies within the Loose Valley Landscape of Local Value. The layout and form of development will be informed by an LVIA/landscape character assessment that demonstrates that potential harmful impacts are mitigated. The site layout shall ensure that there is an appropriate separation between new housing and adjacent non-residential uses and ensure that neighbouring resident's amenity is protected. Development proposals will be of a high standard of design incorporating the use of vernacular building styles and materials.

Number	Policy/paragraph	Change proposed	
		The peripheries of the site will be built at a lower density to reflect the adjacency of to open	
		countryside beyond.	
		 The development will be set back from site boundaries to Stockett Lane and Forstal Road 	
		behind retained and enhanced hedgerows in order to preserve their rural lane character. Any	
		loss of hedgerow for access purposes shall be replanted behind the visibility splay.	
		Landscane / Ecology	
		Landscape/ Ecology The provision of landscape buffers along the site is being deviced that in correcte the retarding	
		The provision of landscape buffers along the site's boundaries that incorporate the retention and an harmonic provision in advances. The provision of landscape buffers along the site's boundaries that incorporate the retention.	
		and enhancement of existing hedgerows.	
		Incorporation of structural landscaping throughout the site and street trees to soften and break Incorporation of structural landscaping throughout the site and street trees to soften and break Incorporation of structural landscaping throughout the site and street trees to soften and break Incorporation of structural landscaping throughout the site and street trees to soften and break Incorporation of structural landscaping throughout the site and street trees to soften and break Incorporation of structural landscaping throughout the site and street trees to soften and break Incorporation of structural landscaping throughout the site and street trees to soften and break Incorporation of structural landscaping throughout the site and street trees to soften and break Incorporation of structural landscaping throughout the site and street trees to soften and break Incorporation of structural landscaping throughout the site and street trees to soften and break Incorporation of structural landscaping throughout the site and street trees to soften and street trees treet trees to soften and street trees treet trees to soften and street trees treet trees treet trees treet trees treet tr	
		up the visual impact of built development	
		The development will be subject to a site-wide strategy to incorporate an appropriate level of highly participal and level policy.	
		biodiversity net gain in accordance with national and local policy	
		A phase 1 habitat survey will be required, which may as a result require on and/or-off site misigation for the existing habitat of level forms.	
		mitigation for the existing habitat of local fauna/flora.	
		 The development proposals are designed to take into account the results of a detailed arboricultural survey, tree constraints plan and tree retention/protection plans 	
		Access, Highways and transportation	
		The principal vehicular access shall be to Forstal Lane.	
		 The Development shall incorporate highway improvement measures to reduce the impact of rat 	
		running on adjacent country lanes.	
		The development shall incorporate pedestrian / cycle links behind existing retained hedgerow,	
		and enable a link to KM49 to the north.	
		Open Space	
		Provision of a minimum of 1.5ha of accessible open space in accordance with the typologies set	
		out within Policies LPRSP13 and LPRINF1	
		The quality and function of accessible open space shall not be prejudiced by the incorporation	
		of any SUDS elements, which if necessary should be independently provided.	
	LPRSA 248 Policy intro	Land to the north and south of Kenward Road totalling 9.1 4.9 ha is included as a draft allocation	
	2. 1.5. (2.15.) 11110	for the development of approximately 100 dwellings at an average density of 30 dwellings per	

Number	Policy/paragraph Change proposed				
		hectare. The following conditions are considered appropriate to be met before development is			
		permitted.			
	LPRSA 248 Design bullet 1	The development shall provide approximately 100 dwellings north and south of Kenward Road at a			
		density not exceeding 30 dph, in a manner that enables the rounding off of the adjacent residential			
		areas at a similar density.			
	LPRSA 248 Design bullet 2	The remainder of the land south of Kenward Road shall be laid out as a new community open space.			
	LPRSA 248 Design bullet 3	The development shall be subject to a single masterplan which demonstrates phasing of both built			
		development and open spaces.			
	LPRSA 248 Landscape/ Ecology	Balancing ponds and swales shall not be counted towards on-site semi/natural open space needs unless it			
	bullet 4	can be demonstrated that they provide appropriate and undisturbed ecological habitat.			
	LPRSA248 Access	 Access points to both sites shall provide junction and sight lines designed to appropriate capacity and safety standards. 			
		Both site access points shall incorporate appropriate pedestrian crossing points to Kenward Road.			
		The southern site shall enable appropriate access to the adjacent agricultural holding in a			
		manner that does not adversely impact upon the amenity and safety of residents and users of			
		the open space.			
		 The southern site shall provide parking for users of the open space in a manner that does not 			
		adversely affect the amenity of the surrounding area.			
		 Replacement provision shall also be provided for any loss of on-street residential parking. 			
		 The development shall deliver appropriate traffic speed management measures to North Street the 			
		High Street / Yalding Hill corridor.			
	LPRSA248 Access Open Space	 The land south of Kenward Road shall provide public open space in the form of approximately: 			
	bullet 4	→ 0.4ha of community allotments/growing area			
		→ ha of new Riverside landscape/habitat			
		→ ha of informal open space			
		→ 0.5ha of recreational open space			
	LPRSA 248 Flood Risk	Flood Risk/Drainage			
		The site should be designed to ensure that it has a positive impact on the River Beult catchment,			
		and does not worsen local flood risks on Mote Road.			
		The only vehicular access to the site is through Flood Zone 3. Any development will be			
		dependent upon acceptable flood safety measures being agreed with the EA.			

Number	Policy/paragraph	Change proposed			
	LPRSA071 Transport new Bullet	Safe pedestrian access along Marley Rd should be established.			
Chapter 9	Chapter 9 Development Management Policies				
	Policy LPR Hou1	Policy LPRHou 1: Development on brownfield land			
		1. Proposals for development on previously developed land (brownfield land) on land outside of smaller villages and the countryside that make effective and efficient use of land and which meet the following criteria will be permitted:			
		a. Where the site has poor environmental value; and			
		b. If the proposal is for residential development, the density of new housing proposals reflects the character and appearance of individual localities and is consistent with policy Hou 5 unless there are justifiable planning reasons for a change in density.			
		2. In exceptional circumstances, the residential redevelopment of previously developed land in the countryside and smaller villages which meet the above criteria will be permitted provided the redevelopment will also result in:			
		a. meetsing the Council standards as set out in other policies policy requirements as set out elsewhere in this plan.			
		b. and the site is, or can reasonably be made, accessible by sustainable modes to Maidstone urban area, a rural service centre or larger village or provides bespoke working from home space.			
	Para 9.31	9.31 The SHMA identifies three sub-categories of specialist residential accommodation for older people:			
		 Retirement living or sheltered housing which comprises self-contained units with some shared facilities and on-site supportive management. Enhanced sheltered housing which typically has 24/7 staffing cover and some shared meals. Extra care which provides personal or nursing care. These facilities may include dementia care. These are counted as bedspaces. 			

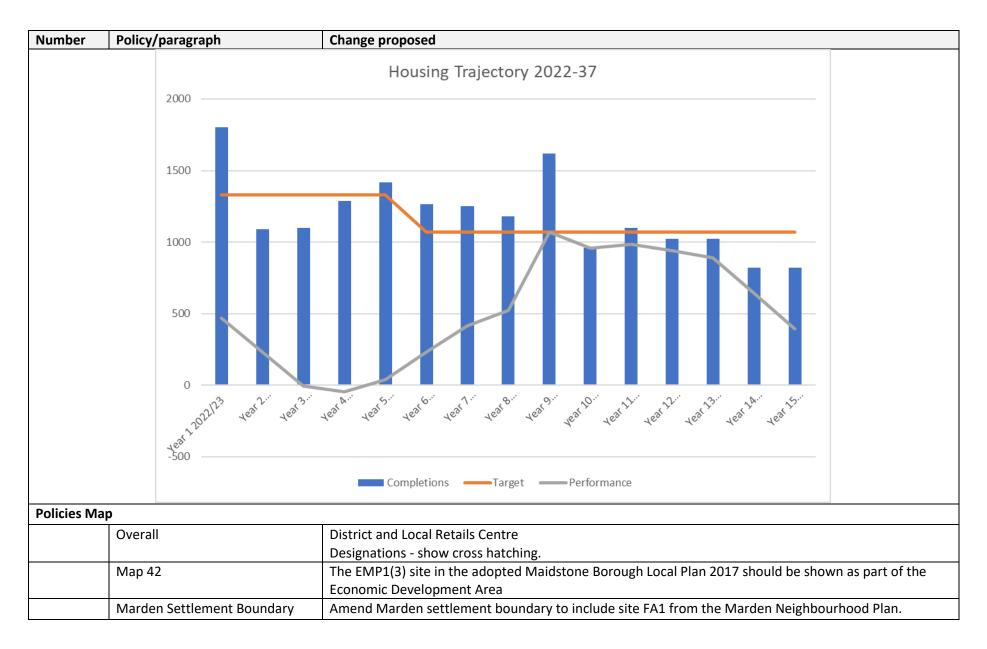
Number	Policy/paragraph	Change proposed			
		9.31(a) The SHMA defines these as Housing with Support and Housing with Care. It identifies a total			
	need of 2,142 speciality housing units as follows:				
			<u>Rented</u>	<u>Leasehold</u>	<u>Total</u>
		Housing with Support	<u>105</u>	<u>1,234</u>	<u>1,339</u>
		Housing with Care	<u>371</u>	<u>432</u>	<u>803</u>
		9.32 The SHMA identifies a total over the plan period comprising or nursing home bedspaces.	•	•	•
	Policy LPRTRA4: Parking Car parking standards for new residential developments will be assessed against the red out in KCC's Interim Guidance Note 3 (IGN3) to the Kent Design Guide <u>as set out in appears to the Set out in app</u>			n appendix XX or any	
		2. For all new non-residential dedevelopments, provision for all Kent County Council as Local Higher given to the standards set out and Medway Structure Plan.	types of vehicle parkin ghway Authority. As a	g should be made in accord starting point of reference,	ance with advice by consideration should
		3. The council may depart from a) Specific local circumstances t including as a result of the deve highway safety concerns and loc b) the successful restoration, recharacter of a conservation area c) allow the appropriate re-use d) Innovative design that can su	hat may require a high lopment site's accessik cal on-street parking professions and re-us a; of the upper floors of k	er or lower level of parking bility to public transport, sho roblems; e of listed buildings or build buildings in town centres or	provision for reasons ops and services, lings affecting the above shop units;
		Any departure from the adopte Authority. New developments should ensu		•	

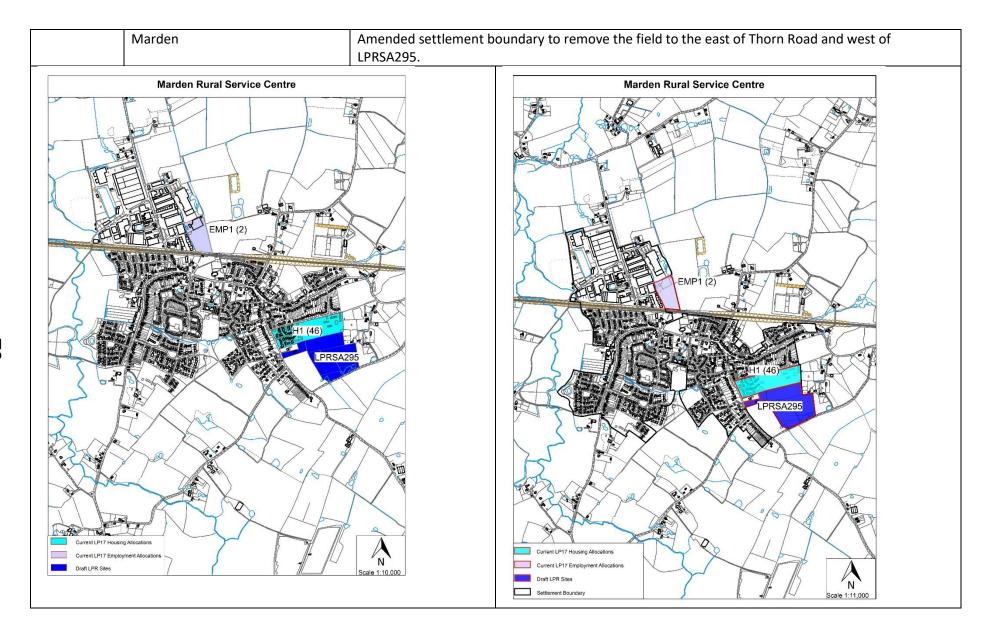
Number	Policy/paragraph	Change proposed
		infrastructure as follows:
		a) New residential dwellings with private on-curtilage parking provision shall provide active Electric Vehicle charging points at a minimum of 1 per dwelling of sufficient capacity to enable as a minimum
		Mode 3 at 7kW with Type 2 connector – 230v AC 32 Amp single phase charging. b) New residential dwellings with private allocated off-curtilage parking provision shall provide cabling to all spaces where practical to allow for future installation of charging points. Cabling shall be of sufficient capacity to enable as a minimum Mode 3 at 7kW with Type 2 connector – 230v AC 32 Amp single phase charging.
		c) Proposals for residential development which includes the provision of communal parking shall provide electric vehicle infrastructure at a rate of 50% active Electric Vehicle charging points, and 50% passive Electric Vehicle charging points.
		4. Proposals for non-residential development which includes the provision of parking shall provide electric vehicle charging points at a minimum rate of 50% active Electric Vehicle charging points, and 50% passive Electric Vehicle charging points
	Para 9.76	The Maidstone Low Emission Strategy (2017) combines the air quality action plan and low emission strategy into one document. It identifies key partners and their responsibility for delivering measures to improve air quality in the exceedance areas and across the borough. Good progress has been made on many of the actions included in the Action Plan, including adopting new Air Quality Planning Guidance, and undertaking a feasibility study into a Low Emission Zone. The review of the Park and Ride service has also been completed and has resulted in a new service using Euro VI buses. A lot of progress has also been made on our 'Clean Air for Schools' programme.
	Policy LPRTRA3	POLICY LPRTRA3: PARK AND RIDE
		The role of park and ride is to provide an alternative to the private car from the outer parts of an urban area to the centre. It is to help combat congestion, air quality issues and bring about environmental benefits
		Maidstone has supported the principle of Park and Ride for a long time. The first site serving the town opened in 1989. At present there are two park and ride sides within Maidstone Borough serving the urban area. These include:
		Willington Street Park and Ride

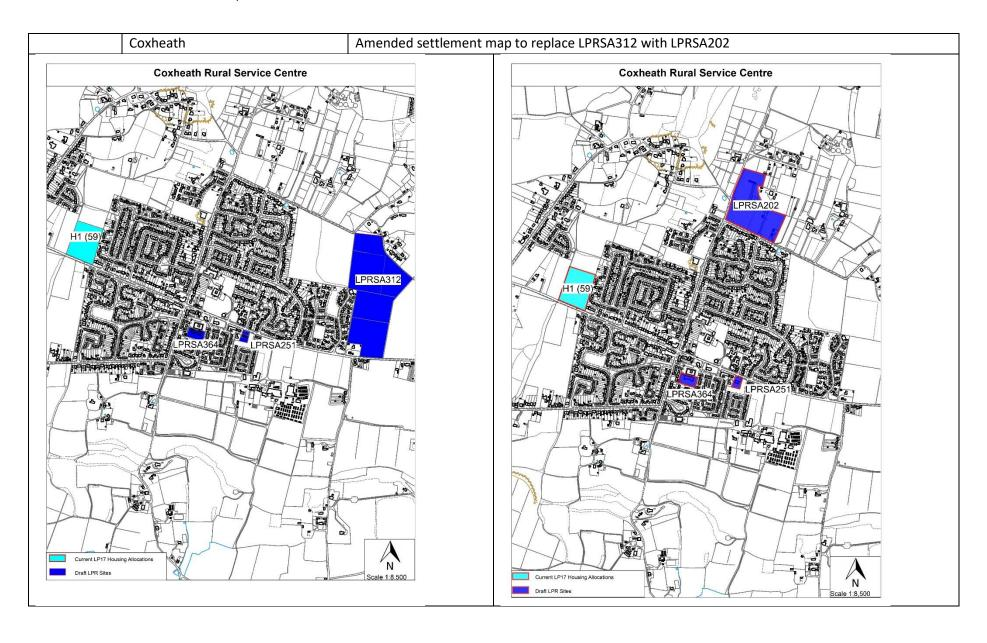
Number	Policy/paragraph	Change proposed
		London Road Park and Ride
		Combined these sites provided a capacity of approximately 918 parking spaces, and a regular service from them to the town centre.
		The Council will keep under regular review future need for park and ride provision, and will consider alternative sites, if required.
		Policy LPRTRA3: Park & Ride
		The following sites, as defined on the policies map, are designated bus Park and Ride sites:
		i. London Road (to serve the A20 west corridor); and
		ii. Willington Street (to serve the A20 east corridor).
		The council will seek to protect these sites to be maintained as Park and Ride sites and will seek opportunities for new Park and Ride sites in the borough, especially in and around the Maidstone Urban Area.
	Paragraph 9.98	In order to build well-functioning, sustainable communities, it is essential that adequate community facilities are provided. The NPPF emphasises the importance of creating healthy, inclusive communities, with appropriate facilities, to create attractive residential environments. Community facilities encompass open spaces educational, cultural and recreational facilities, including schools, libraries, places of worship, pubs, meeting places, cultural buildings (such as museums and theatres) and sports venues.
	Policy LPRINF2	Adequate accessibility to community facilities, including social, education and other facilities, is an essential component of new residential development.
		1. Residential development which would generate a need for new community facilities or for which spare capacity in such facilities does not exist, will not be permitted unless the provision of new,

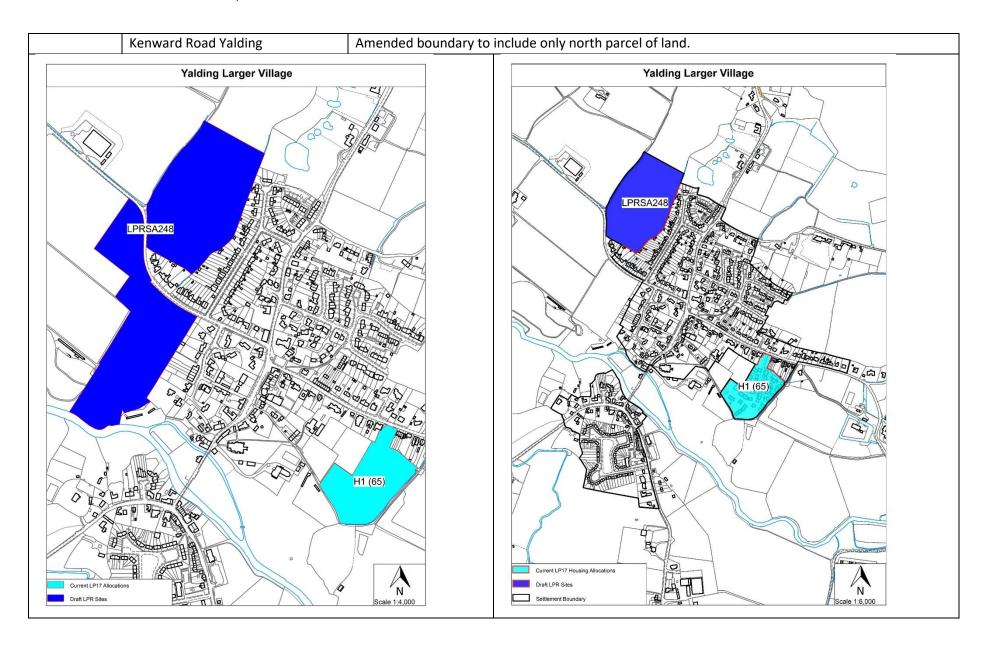
Number	Policy/paragraph Change proposed				
		extended or improved facilities (or a contribution towards such provision) is secured as appropriate by			
		planning conditions, through legal agreements, or through the Community Infrastructure Levy.			
		2. Proposals requiring planning permission which would lead to a loss of community facilities will not be permitted unless:			
		 It is evidenced that a need within the locality no longer exists, and it is not commercially viable (supported by audited financial reports and a reasonable level of proper marketing evidence); 			
		 or a replacement facility acceptable to the council is provided or secured. 			
		3. Specific proposals affecting existing open space, sports and recreation assets requiring permission will not be permitted unless they accord with the relevant sections of the NPPF and Sport England's Playing Field Policy where relevant.			
		3. 4. The council will seek to ensure, where appropriate, that providers of education facilities make provision for dual use of facilities in the design of new schools and will encourage the dual use of education facilities (new and existing) for recreation and other purposes.			
	Policy LPRENV1 (1)	Applicants will be expected to ensure that new development affecting a heritage asset incorporates measures to conserve, and where possible enhance, the significance of the heritage asset and its setting. This includes responding positively to views of and from that asset. This also includes the potential public benefits from development impacting a heritage asset.			
	Policy LPRENV1 (3)	Where development is proposed for a site which includes or has the potential to include heritage assets with archaeological interest, applicants must submit a proportionate landscape assessment by way of an appropriate desk-based assessment and, where necessary, a field evaluation. This will be used to inform development and identify opportunities to enhance awareness, understanding and enjoyment of the historic environment to the benefit of community.			
	Policy LPRENV1 (4)	The council will apply the relevant tests and assessment factors specified in the National Planning Policy Framework when determining applications for development which would result in the loss of, or harm to, the significance of a heritage asset and/or its setting. This includes applying this policy to non-designated heritage assets where a balanced judgement will be required having regard to the scale of any harm or loss and the significance of the heritage asset.			

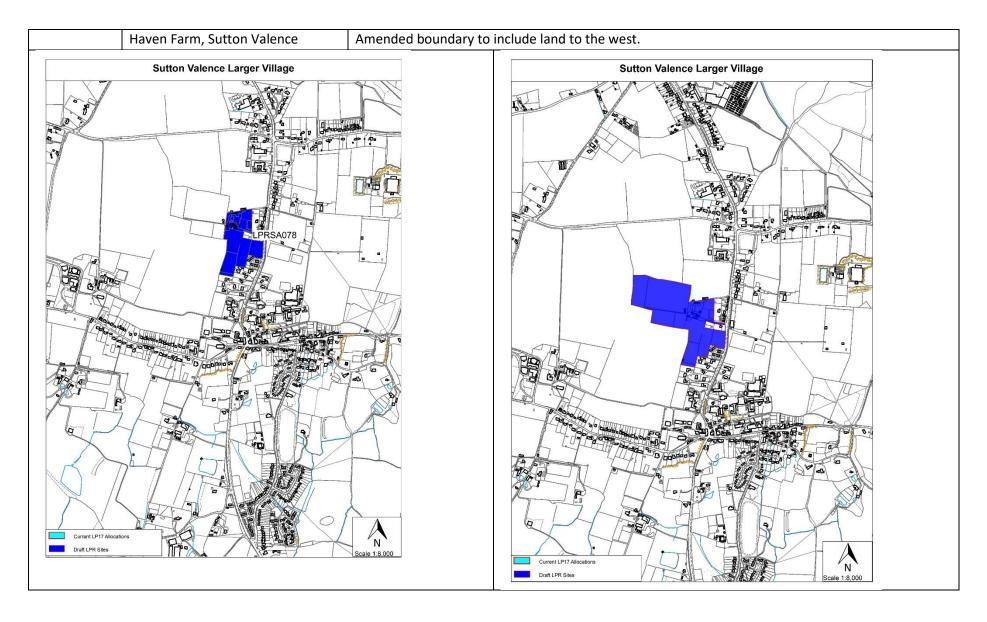
Number	Policy/paragraph	Change proposed
	Policy LPRQ&D1 (2)	2. New dwellings should meet the Building Regulations optional requirement for tighter water
		efficiency of 110l per person, per day.
		2 New dwellings should be built to ensure that wholesome water consumption is not greater than 110
		litres/person/day.
	Paragraph 9.126	Light pollution or obtrusive light can have a negative impact on ecology and physiology and therefore
		should be minimized where possible. Glare from external lighting can intrude on to the tranquillity of a
		place and this should be avoided in certain landscapes and habitats. Particular consideration should be
		given to dark skies of the Kent Downs AONB, as set out in the Kent Downs AONB Management Plan and
	- II	to the dark skies of the High Weald AONB, as set out in the High Weald AONB Management Plan.
	Policy LPRQ&D3 Ending	In town, district and local centres as set out in policy LPRSP11(c), signage should be at ground floor level
	- II	unless there is sufficient justification for them above this level.
	Policy LPRQ&D5	1. The conversion of rural buildings will be permitted where the following criteria are met (additional criteria vi):
		vi. In addition and where relevant, account should be taken of the Kent Farmsteads Guidance and the
		Kent Downs AONB Farmstead Guidance.
		Conversion for non-residential purposes
		$\underline{2}$. In addition to criteria $1(i - v_{\underline{i}})$ above,
		Conversion for residential purposes
		3. In addition to criteria 1(i – vi) above,
	Policy LPRQ&D6	2) New dwellings shall be built to the higher levels of water efficiency of 110l per person per day
		as set out in building regulations part G of the Building Regulations.
Chapter 10	Monitoring and Review - None	
Chapter 11	Appendices - None	
Updated Tr	ajectory to include changes to Ir	victa Barracks delivery timeframe.

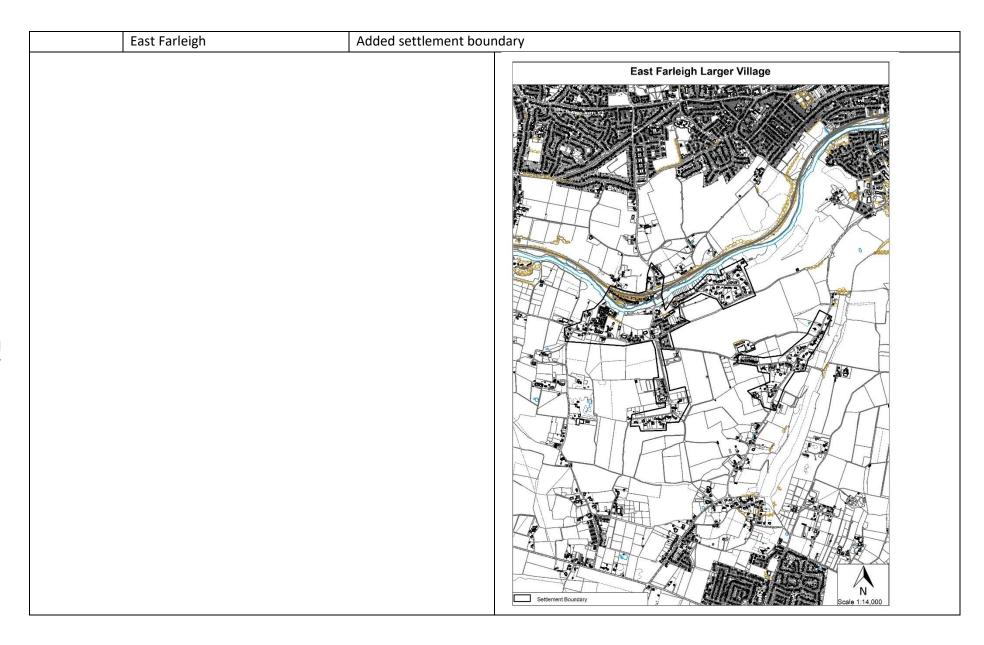


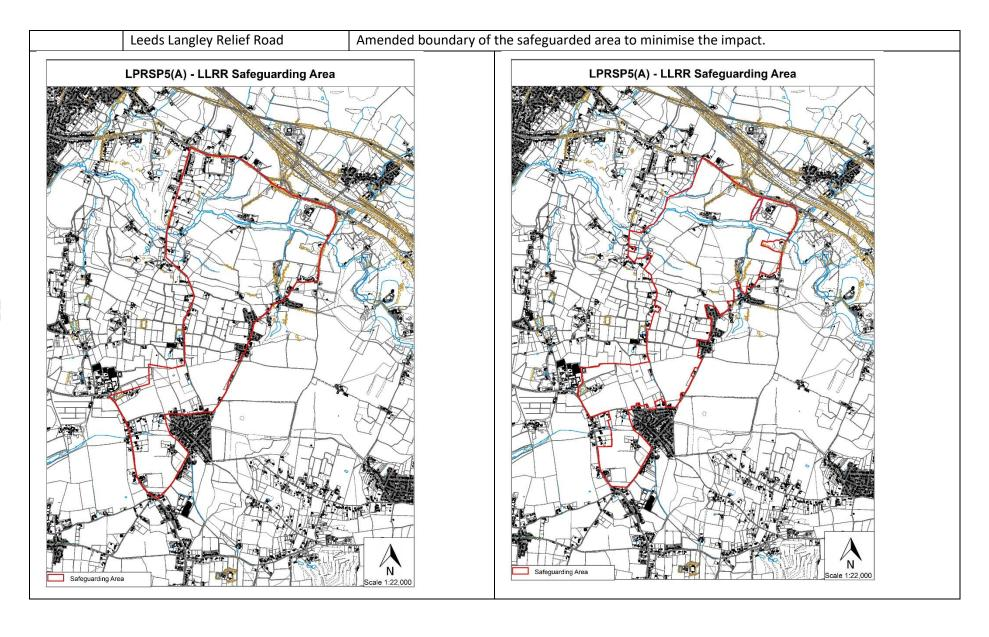












Agenda Item 15

By virtue of paragraph(s) 3 of Part 1 of Schedule 12A of the Local Government Act 1972.